



Project FORTH REPLACEMENT CROSSING

Document title

# CONSTRUCTION NOISE MONITORING REPORT: MARCH 2014

01	09/04/14	Comments addressed	DKE	MWN	MWN
00	23/04/14	First Revision	DKE	MWN	MWN
Rev	Rev. Date	Purpose of revision	Made	Checked	Approved

Document status

### FOR REVIEW

Made by: David Keable	Checked By: Martin Wilson	Checked By: Martin Wilson		
Initials: DKE	Initials: MWN			
Document number		Rev		

REP-00173

This document is intellectual property of FCBC Construction JV. Copying, distribution, usage, and information on contents of this are forbidden unless explicitly authorized.



#### **Contents**

- 1. Introduction
- 2. Noise Monitoring Locations
- 3. Noise Monitoring Results



#### 1 Introduction

- 1.1 Monitoring of construction noise is being undertaken by FCBC during the construction of the new Forth Crossing and the associated road network. This report covers the month of March 2014. The objective of this report is to detail the monitoring that has been undertaken across the site during this period and to present the construction noise monitoring results acquired for March 2014.
- 1.2 Monitoring of construction noise has been undertaken in accordance with the Code of Construction Practice (CoCP) and the Noise and Vibration Management Plan (NVMP).



#### 2 Noise Monitoring Locations

- 2.1 During March 2014, construction noise was monitored using permanent, continuous noise monitoring devices at the locations listed in Table 1. The majority of the monitors were installed throughout November and December 2011, with additional monitors installed at Scotstoun Park (Arup's Office) and Newton during March 2012 and a further sound level meter installed at Whinny Hill during March 2012.
- 2.2 At some monitoring locations, the noise monitoring devices are accompanied by associated weather stations. Weather stations are present at Echline Field, Tigh-Na-Grian, Clufflat Brae, Dundas Home Farm, Butlaw Fisheries, Linn Mill and Whinny Hill.
- 2.3 Various construction works were undertaken across the site during March 2014. The main construction activities undertaken in the locality of each of the noise meters during the period have been listed in Table 1.



**Table 1: Monitoring Locations** 

Ref.	Monitoring Location	Crossing or Network	Main Construction Activities During March 2014
M1	Whinny Hill	Network	Verge filling     Rock excavation  N.B. No evening, night time or Sunday daytime construction in vicinity.
М3	Tigh-Na-Grian	Crossing	Central Tower rebar, formwork & concreting works     North Tower rebar, formwork & concreting works     Pier N1 de-stressing wells, cleaning of cofferdam
M4	North Leg	Crossing	Central Tower rebar, formwork & concreting works     North Tower rebar, formwork & concreting works     Pier N1 de-stressing wells, cleaning of cofferdam
M6	Port Edgar	Crossing	<ul> <li>Central Tower rebar, formwork &amp; concreting works</li> <li>South Tower rebar, formwork &amp; concreting works</li> <li>Pier S1 de-stressing wells work</li> <li>Pier S3 cofferdam construction</li> <li>Pier S5 rebar, formwork &amp; concreting works</li> <li>Pier S6 rebar, formwork &amp; concreting works</li> <li>Bearing fitting at Piers S7 and S8</li> </ul>
M7	Butlaw Fisheries	Crossing	<ul> <li>Central Tower rebar, formwork &amp; concreting works</li> <li>South Tower rebar, formwork &amp; concreting works</li> <li>Pier S1 de-stressing wells work</li> <li>Pier S3 cofferdam construction</li> <li>Pier S5 rebar, formwork &amp; concreting works</li> <li>Pier S6 rebar, formwork &amp; concreting works</li> <li>Bearing fitting at Piers S7 and S8</li> </ul>
M10	Inchgarvie Lodge	Crossing	<ul> <li>Central Tower rebar, formwork &amp; concreting works</li> <li>South Tower rebar, formwork &amp; concreting works</li> <li>Pier S1 de-stressing wells work</li> <li>Pier S3 cofferdam construction</li> <li>Pier S5 rebar, formwork &amp; concreting works</li> <li>Pier S6 rebar, formwork &amp; concreting works</li> <li>Bearing fitting at Piers S7 and S8</li> <li>Launch – install plates to props, king post works and structural steel works</li> </ul>
M11	Linn Mill	Network (close proximity to Crossing)	<ul> <li>Launch – install plates to props, king post works and structural steel works</li> <li>Pier S5 rebar, formwork &amp; concreting works</li> <li>Pier S6 rebar, formwork &amp; concreting works</li> <li>Bearing fitting at Piers S7 and S8</li> <li>N.B. No night time or Sunday daytime construction in vicinity.</li> </ul>



M13	Clufflat Brae	Crossing	<ul> <li>Launch – install plates to props, king post works and structural steel works</li> <li>N.B. No night time or Sunday daytime construction in vicinity.</li> </ul>
M14	Springfield	Network	<ul> <li>Launch – install plates to props, king post works and structural steel works</li> <li>N.B. No night time or Sunday daytime construction in vicinity.</li> </ul>
M15	Echline Field	Network	<ul> <li>Launch – install plates to props, king post works and structural steel works</li> <li>Gyratory – cut batters/shaping rock</li> <li>A904 tie in road works, including verge fill, kerbing and placing/trimming of type 1 sub-base for footpath</li> <li>N.B. No night time or Sunday daytime construction in vicinity.</li> </ul>
M16	Scotstoun	Network	Utilities works     Structure works     Brash removal  N.B. No night time or Sunday daytime construction in vicinity.
M17	Dundas Home Farm	Network	Utility works Fill south bund/landscape Planting  N.B. No night time or Sunday daytime construction in vicinity.
M18	Newton	Network	No works



#### 3 Noise Monitoring Results

- 3.1 All noise monitoring results for construction days have been presented in charts using the template provided in the Construction Noise Monitoring Information Note, as available on the project website (<a href="http://www.transportscotland.gov.uk/files/documents/projects/forth-replacement/FRC\_Construction\_Noise\_Monitoring\_Information\_Note\_2.pdf">http://www.transportscotland.gov.uk/files/documents/projects/forth-replacement/FRC\_Construction\_Noise\_Monitoring\_Information\_Note\_2.pdf</a>). All charts can be found in the appendices of this report.
- **3.2** With regard to the noise monitoring results charts, the following should be noted:
  - All locations are considered as either 'Main Crossing' or 'Network Connections', as set out in Table 1. Main Crossing works are undertaken during the day, evening and night time periods. Network connection works, however, are undertaken during the daytime only. The inclusion of data in the graphs reflects this. Although Linn Mill is considered as a network location, the potential for marine works near the south shore to be heard has been recognised. As a result, evening and night time data has been included for this location although no network connection construction activities have been undertaken during these periods.
  - Noise data for days, evening and nights on which no construction works were conducted have been excluded from the monthly average results presented in the graph. Additionally, no investigations into the L<sub>AFmax</sub> exceedances during these periods have been made as they would have been caused by non-construction related factors. However, noise results (L<sub>Aeq</sub> and L<sub>AFmax</sub>) for any days, evenings and nights on which no construction works have been conducted have been presented in the graphs in greyed out areas.
  - An average for Sunday construction noise data has been included on the graphs where applicable; in locations where no Sunday works have been undertaken no average is shown.
  - As set out in the CoCP, the assessment time for evening, nights and Sunday daytime is 1 hour periods. To present the construction noise results for these periods, therefore, the maximum L<sub>AFmax</sub> (fast time response) and maximum L<sub>Aeq</sub> within the overall evening/night time period has been taken. It should be noted, therefore, that the average shown for these periods is an average of only the highest L<sub>Aeq</sub> results.



• Where noise data is missing for days, evening or nights during which construction works were conducted, this has been indicated. No results are available for March for Port Edgar as the meter was damaged during adverse weather conditions. Results are also not available for the North Leg for March due to an error with the device that was not detected due to the inaccessibility of this device. Due to device error there a number of dates which have intermittent missing data. They are as follows:

o Tigh-Na-Grian: 1st & 2nd March

Scotstown: 17<sup>th</sup> & 18<sup>th</sup> March

Butlaw Fisheries: 17<sup>th</sup>, 23<sup>rd</sup> and 24<sup>th</sup> March

Echline: 1<sup>st</sup> to 4<sup>th</sup> March

Linn Mill: 28<sup>th</sup> March

- 3.3 Results demonstrate that the monthly average total construction noise results for daytime were within the threshold levels for all monitoring locations for March 2014, with the exception of Scotstoun. For the evening period, all monitoring locations were within the threshold levels. For the night time periods, there were exceedances at all locations; Butlaw Fisheries, Clufflat Brae, Inchgarvie, Tigh-Na-Grian and Linn Mill. With regard to the Sunday averages (for applicable monitoring locations), there were exceedances of both the day time and night time Sunday averages. Exceedances of the daytime Sunday average occurred at Butlaw Fisheries and Inchgarvie. Exceedances of the night time Sunday average occurred at Butlaw Fisheries, Inchgarvie, Linn Mill and Tigh-Na-Grian.
- 3.4 The exceedances noted are not thought to have been caused by increased noise levels due to construction. Each of the exceedances of the averages and Sunday averages, with the exception of the daytime averages at Scotstoun, were found to be affected by increased noise levels due to periods of adverse weather and traffic. Audio demonstrates that the increased levels were caused by waves and birds at Butlaw Fisheries and raindrops at Linn Mill and strong wind have also contributing to increased levels at these locations. With regard to the averages reported for evening, night time and Sunday periods, it should be noted that these averages are based only on the highest L<sub>Aeq</sub> levels for 1 hour periods which can affect the averages.
- 3.5 The exceedance of the daytime average at Scotstoun is due to increased background noise levels due to the location of the meter directly adjacent to the road. The average for March is consistent with levels for previous months.



- 3.6 During March 2014, some exceedances of the maximum noise thresholds also occurred. Each exceedance of the threshold was investigated using triggered audio recordings, records of construction works (i.e. site programmes and diaries and daily marine reports) and analysis of weather station data, where required. A Noise and Vibration Investigative Report (NVIR) spread sheet has been produced detailing the results of the investigation for each exceedance. Where the exceedances are due to construction works, a detailed NVIR has been completed which details the results of the investigation in addition to any additional mitigation measures required.
- 3.7 The majority of exceedances at all locations were caused by factors including periods of adverse weather, localised noises at nearby properties and bird calls. At some locations, notably Scotstoun and Echline, existing traffic noise had an effect on maximum noise levels during the period covered in this report.
- **3.8** A summary of the findings for exceedances occurring at each of the locations can be found in Table 2.

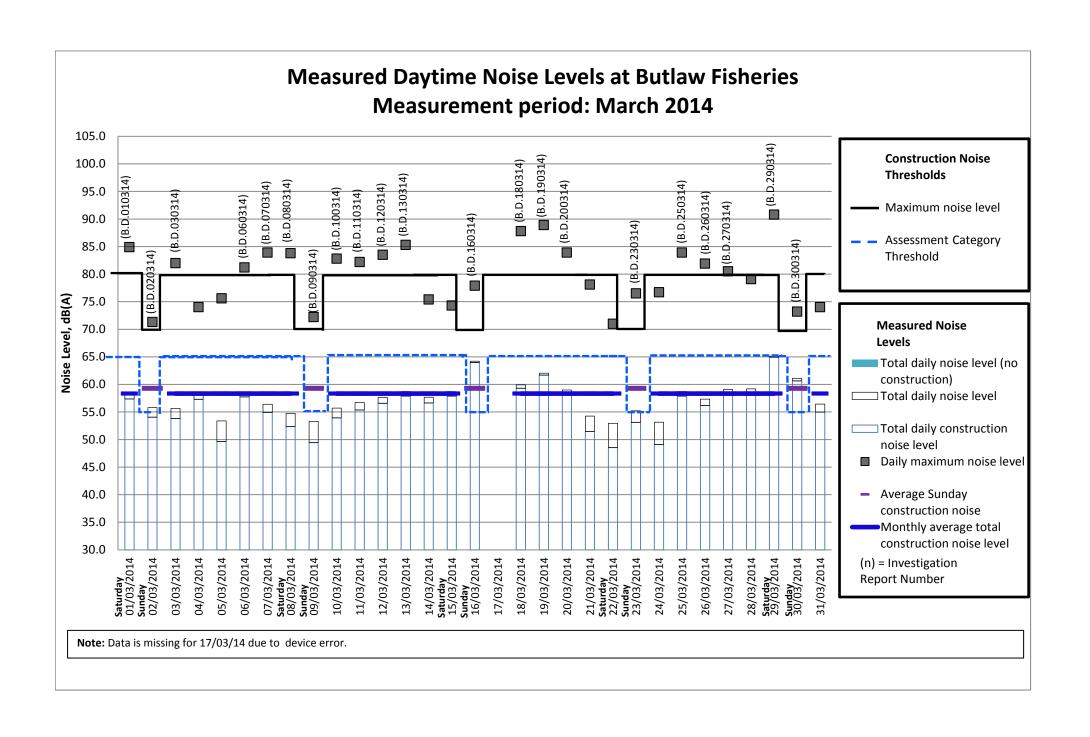


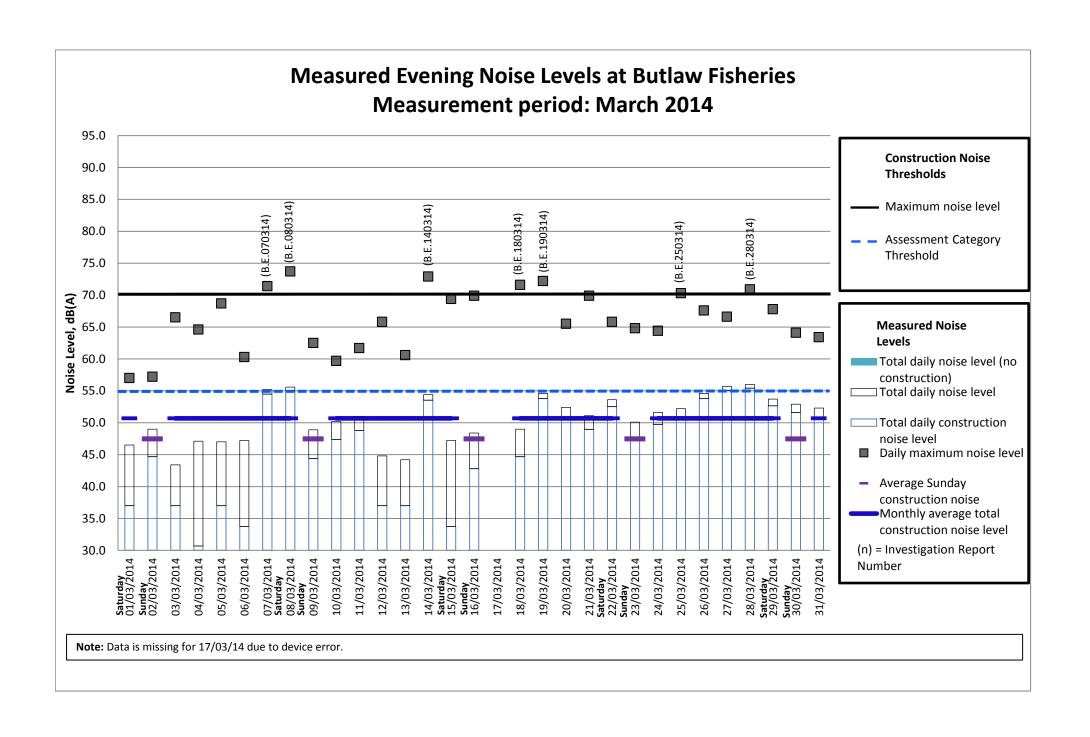
**Table 2: Summary of Exceedances at Monitoring Locations** 

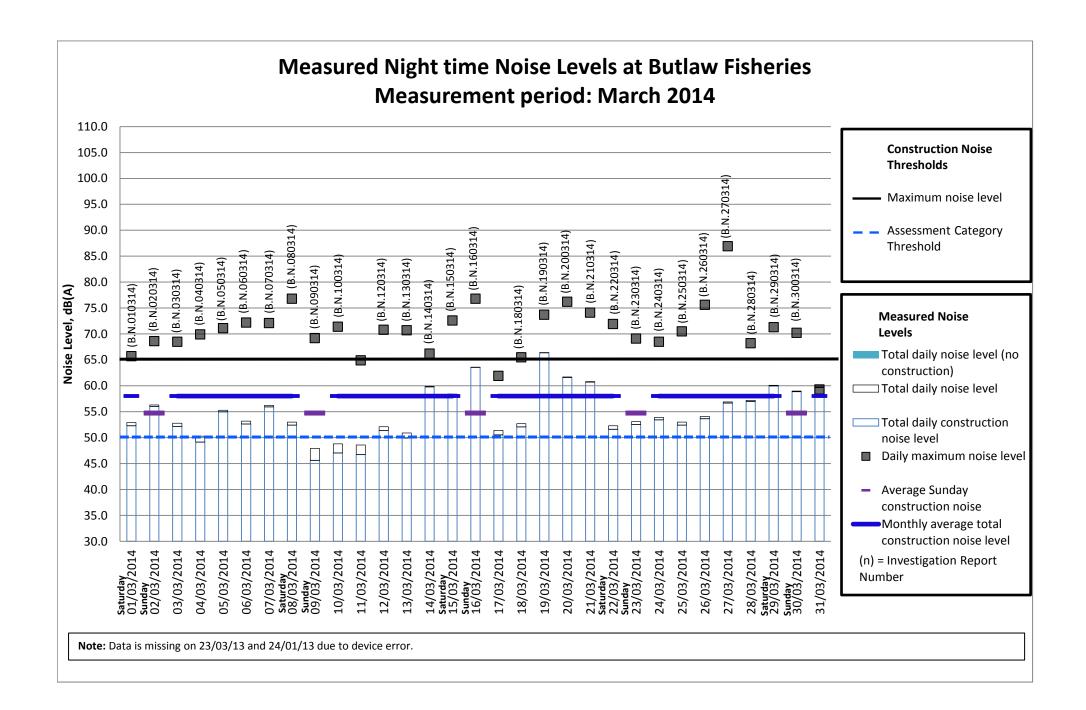
Monitoring Location	Summary of Exceedance Details
Butlaw Fisheries	During March the maximum noise threshold was exceeded on 55 occasions (daytime, 21; evening, 6; night time, 28). No exceedances were related to construction works. Exceedances were attributed to non-construction factors, including waves, adverse weather, planes and birds.
Clufflat Brae	During March the maximum noise threshold was exceeded on 55 occasions (daytime, 19; evening, 7; night time, 29). No exceedances were found to be due to construction works. Exceedances were found to be largely due to wind.
Inchgarvie Lodge	During March the maximum noise threshold was exceeded on 55 occasions (daytime, 15; evening, 9; night time, 31). No exceedances were attributed to construction works. Investigations found residents at the property, planes, birds and adverse weather to be the main contributing factors to the exceedances at this location.
Linn Mill	During March the maximum noise threshold was exceeded on 56 occasions (daytime, 15; evening, 11; night time, 30). Three construction related exceedances were recorded at this location during the day time, one due to a reversing vehicle and the other two due to plant movements. However, the exceedances at this location were largely due to adverse weather and birds.
Tigh-Na- Grian	During March the maximum noise threshold was exceeded on 41 occasions (daytime, 12; evening, 1; night time, 28). Exceedances were due to non-construction factors, notably wind, with some caused by birds, planes and FRB traffic.
Dundas Home Farm	During March the maximum noise threshold was exceeded on 8 occasions. These exceedances were not caused by the works. The exceedances were due to crow bangers, birds and local residents.
Echline	During March the maximum noise threshold was exceeded on 23 occasions. No exceedances at this location were due to construction activities. Exceedances were largely attributed to vehicles passing by on the adjacent roads, adverse weather conditions and local residents.
Scotstoun	During March the maximum noise threshold was exceeded on 24 occasions. No exceedances were due to construction. Exceedances were largely attributed to vehicles passing by on the adjacent road.
Whinny Hill	During March the maximum noise threshold was exceeded on 15 occasions. Exceedances were not due to construction activities. Exceedances were due to a range of factors such as planes, birds and adverse weather conditions.

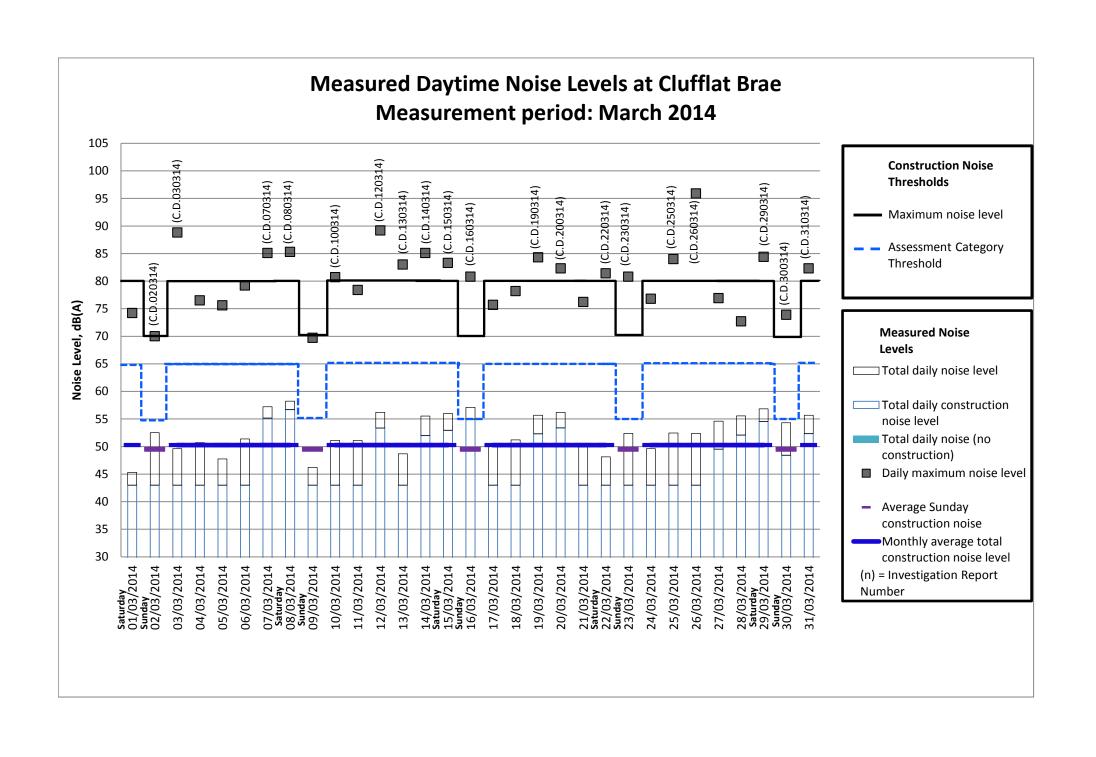


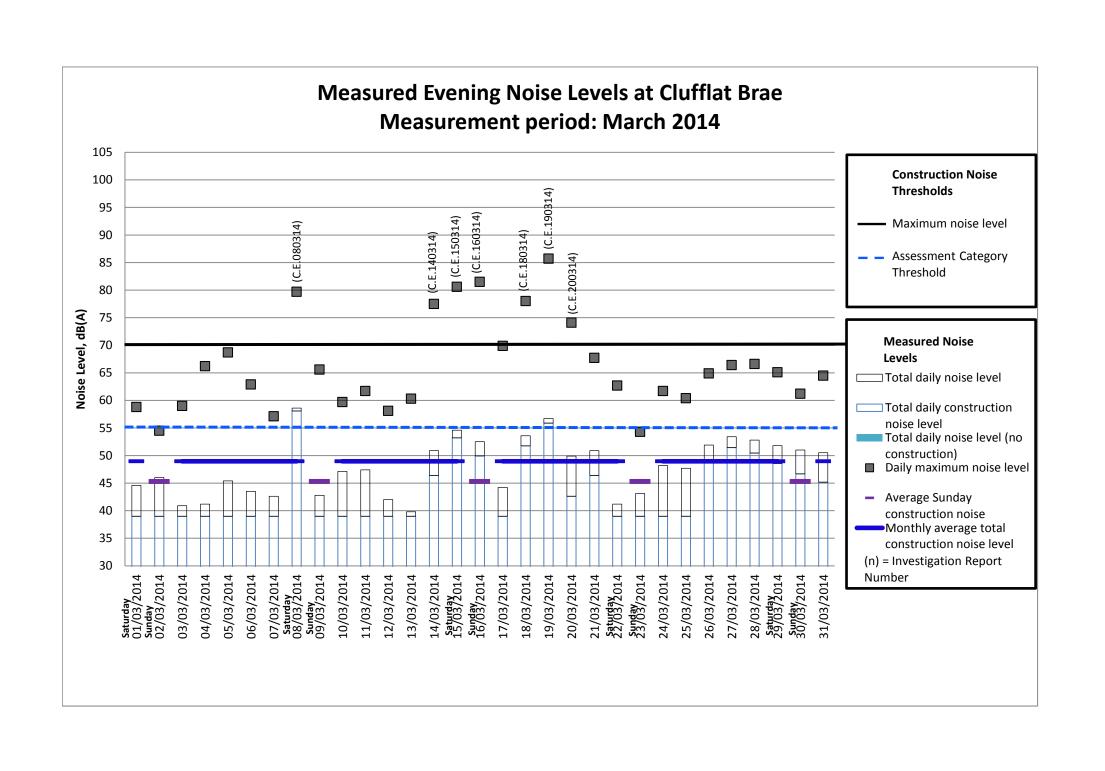
#### **APPENDIX A**

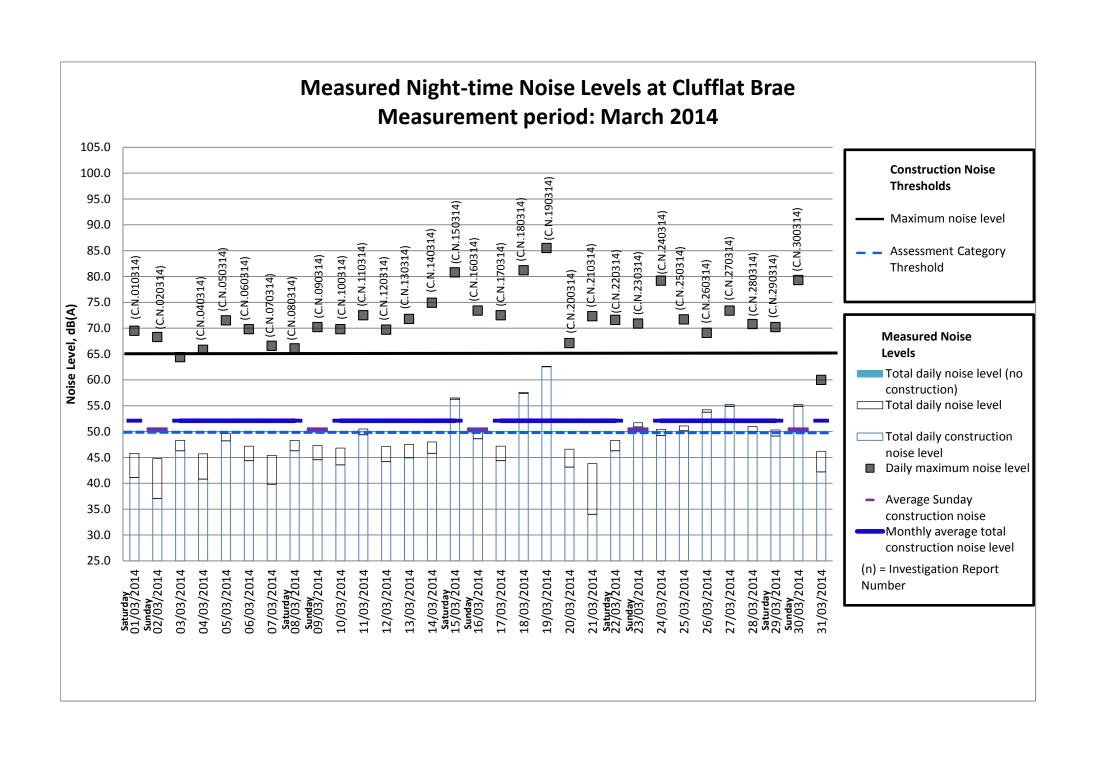


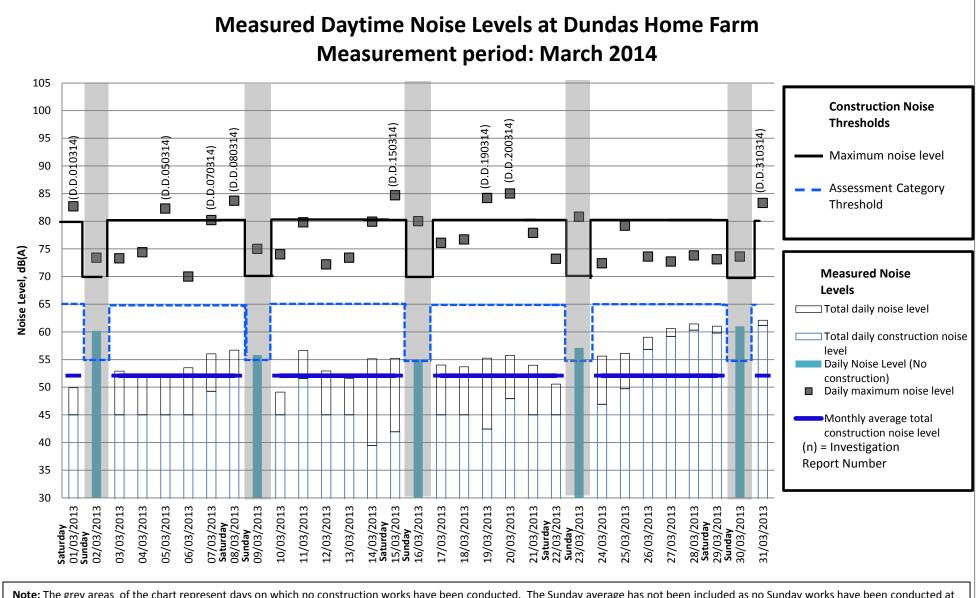




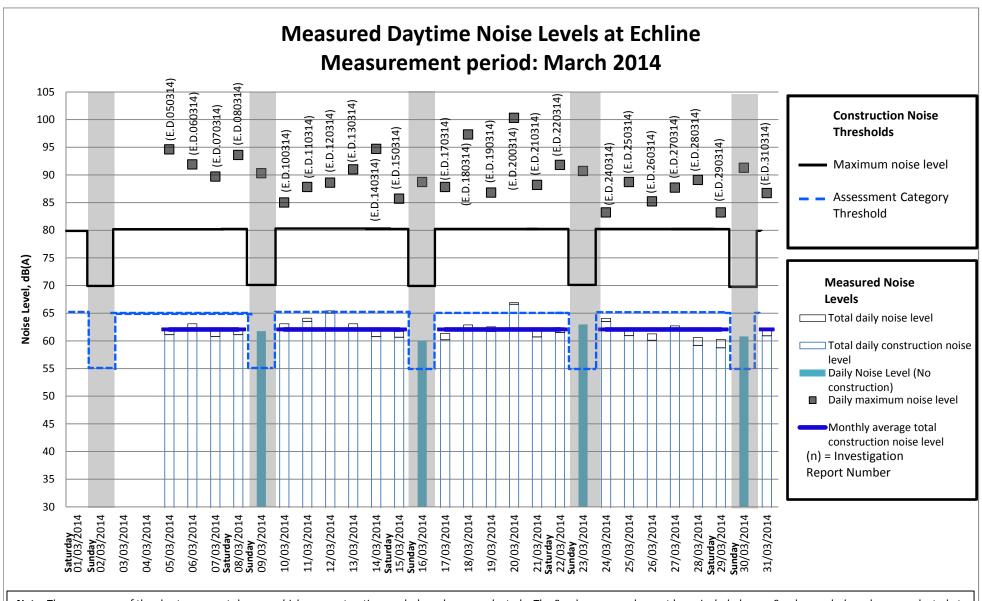




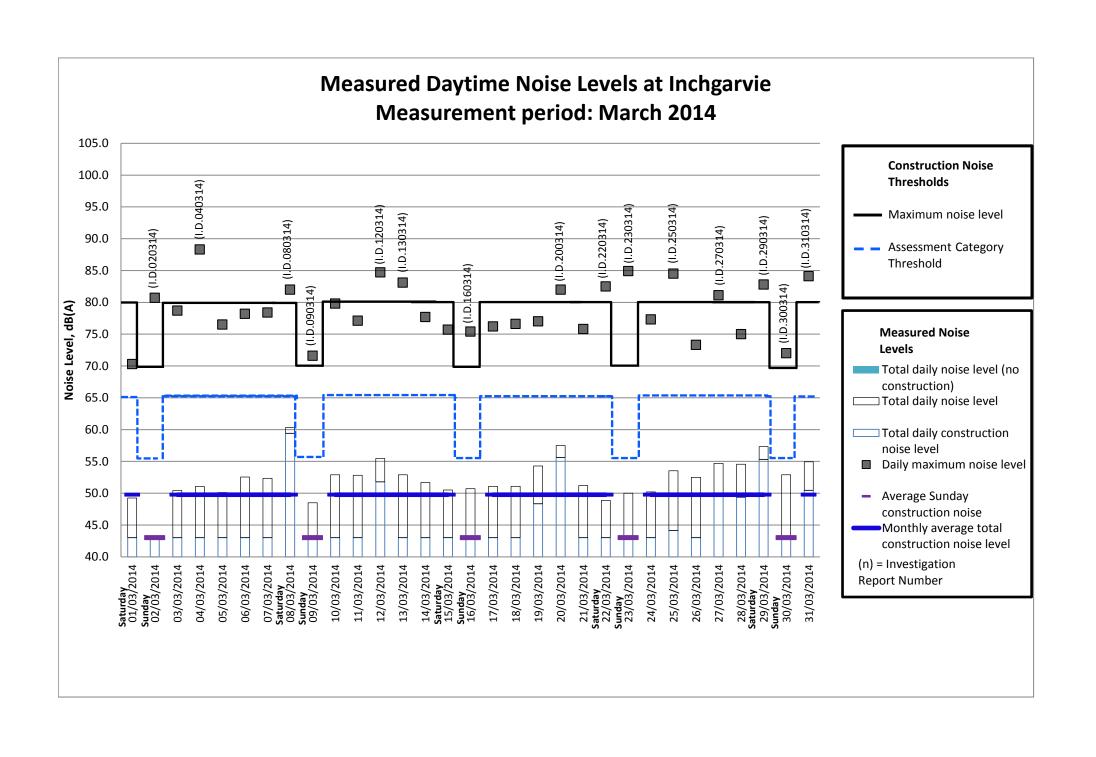


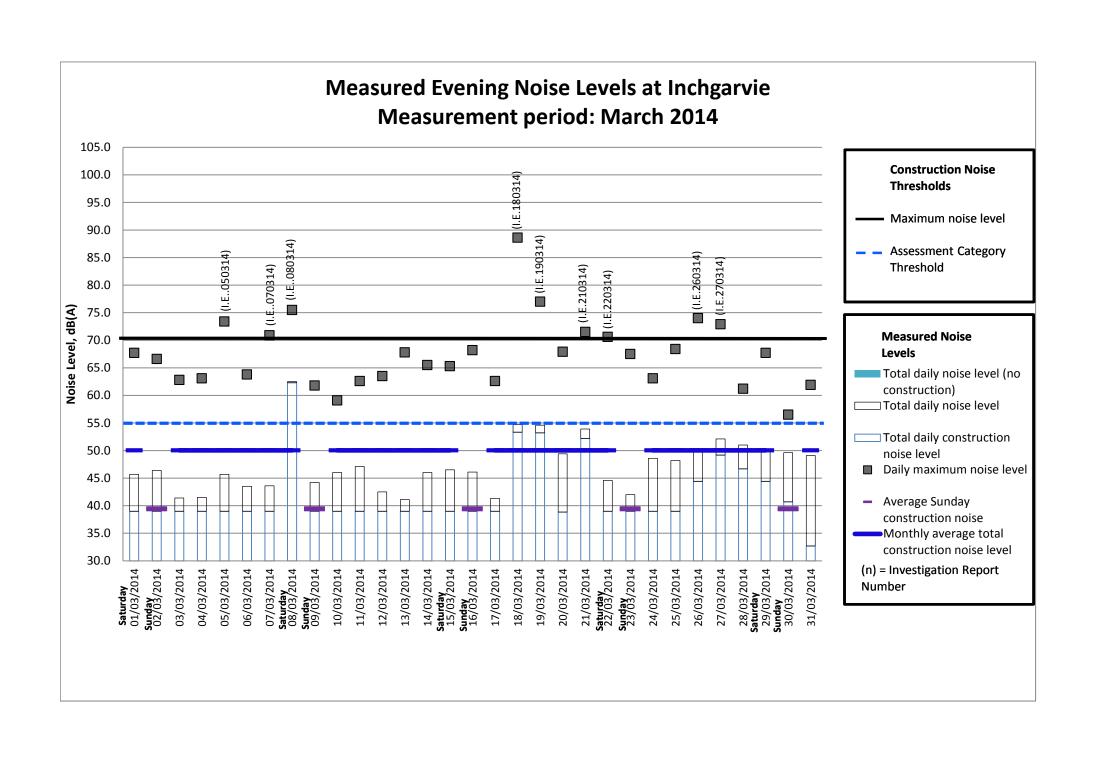


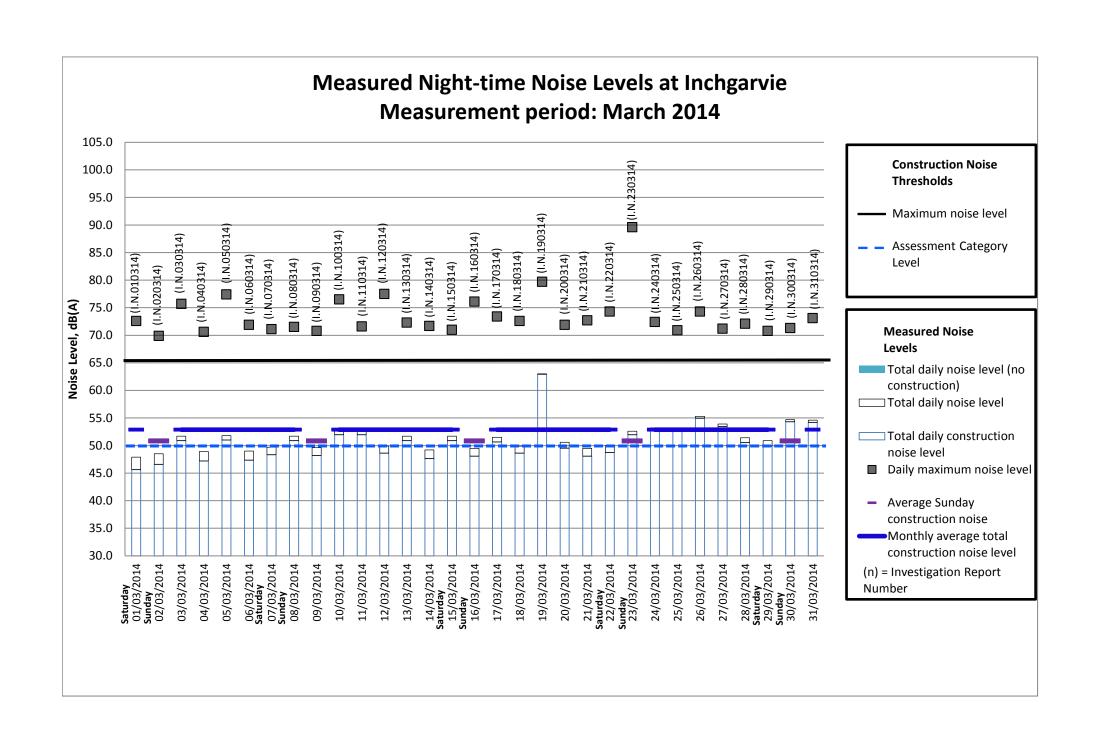
**Note:** The grey areas of the chart represent days on which no construction works have been conducted. The Sunday average has not been included as no Sunday works have been conducted at this location.

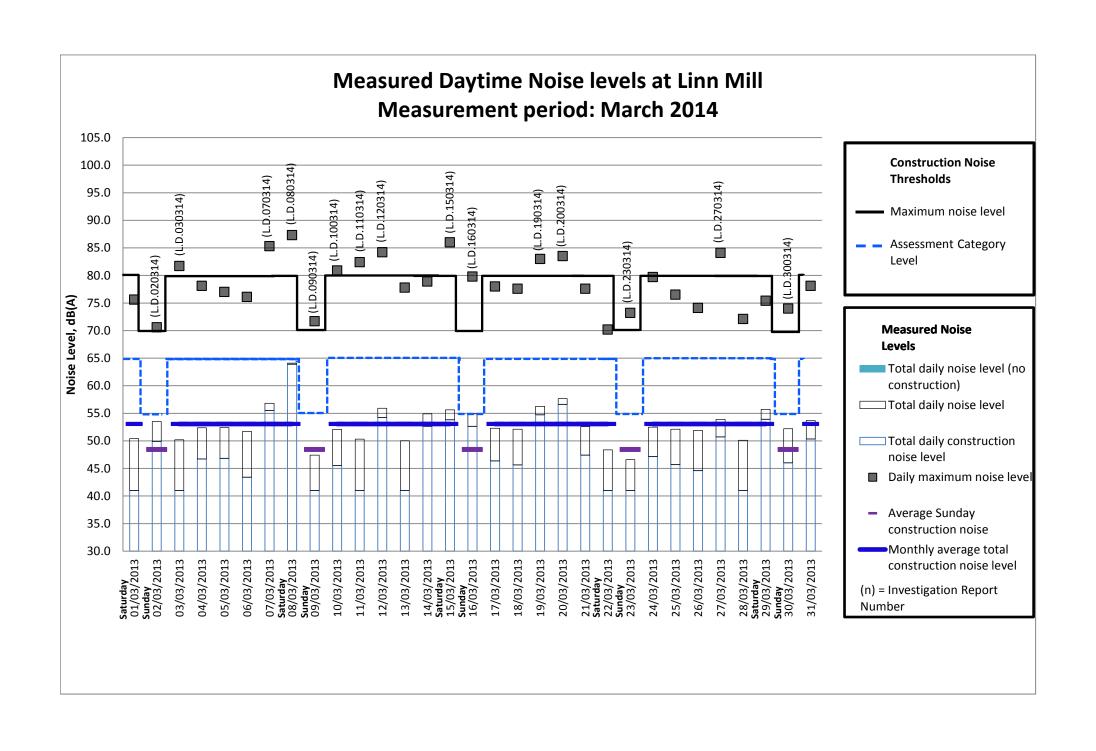


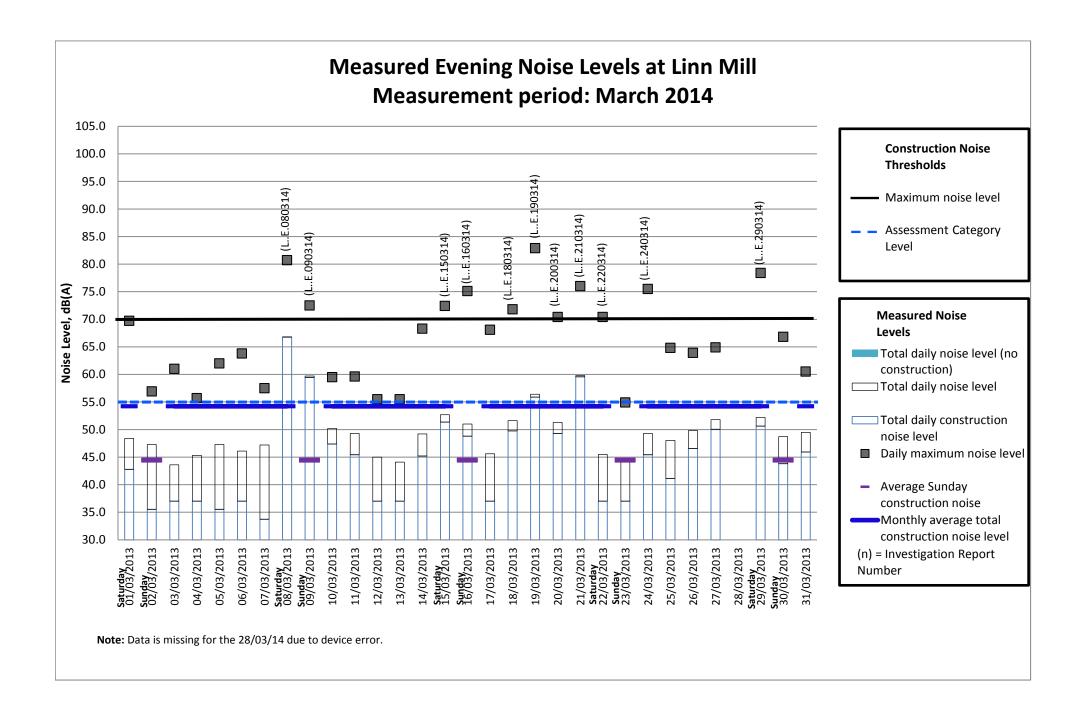
**Note:** The grey areas of the chart represent days on which no construction works have been conducted. The Sunday average has not been included as no Sunday works have been conducted at this location. Data is missing for 01/03/14 -04/03/14 due to device error.

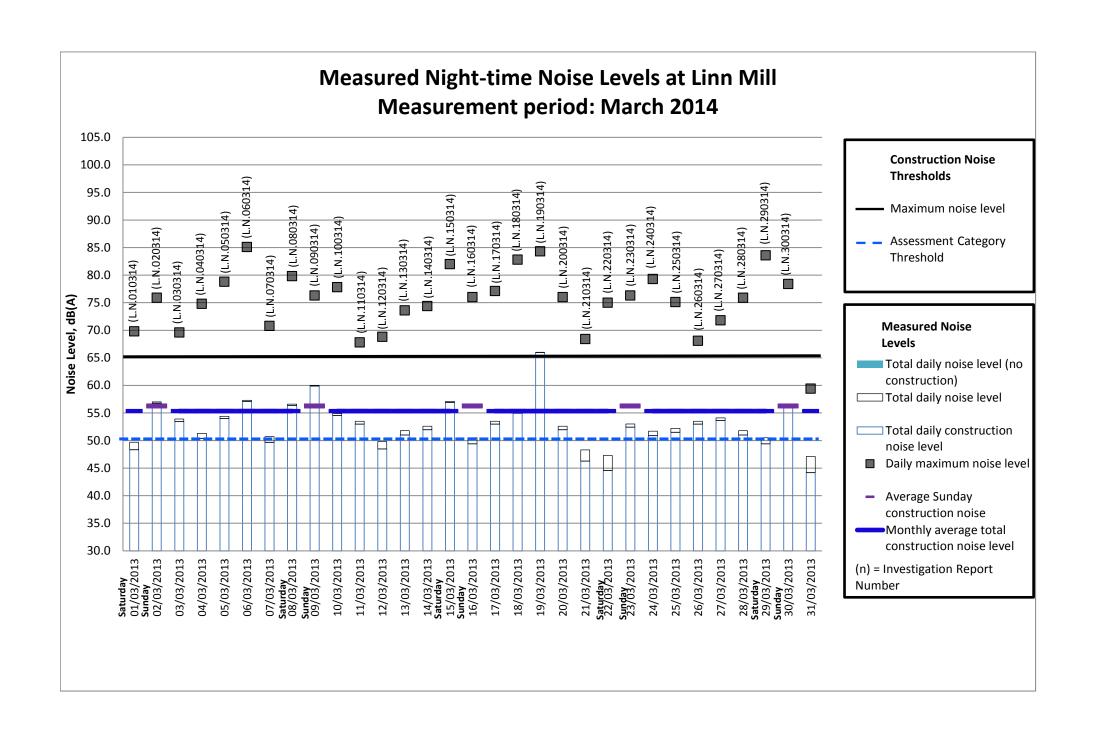


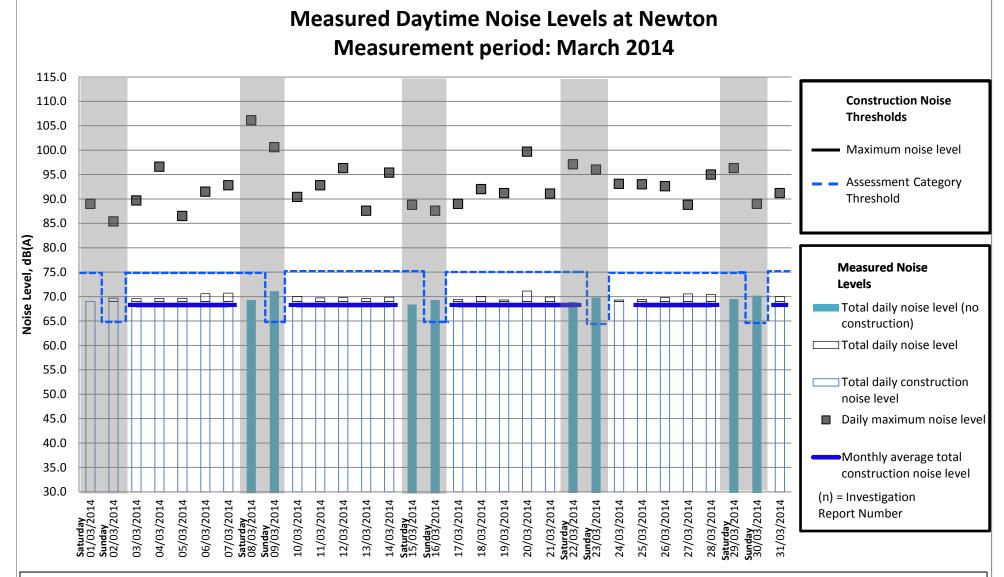




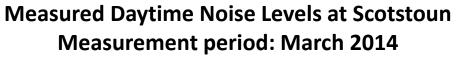


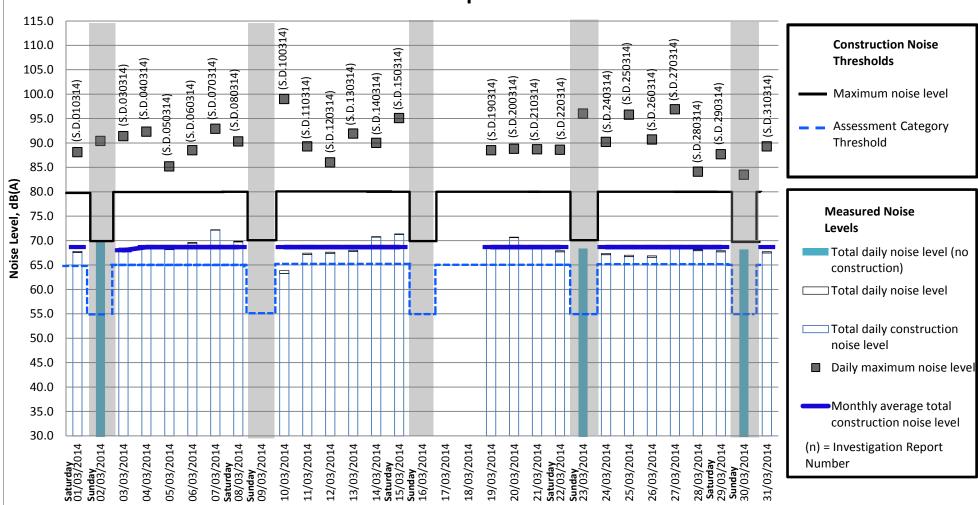




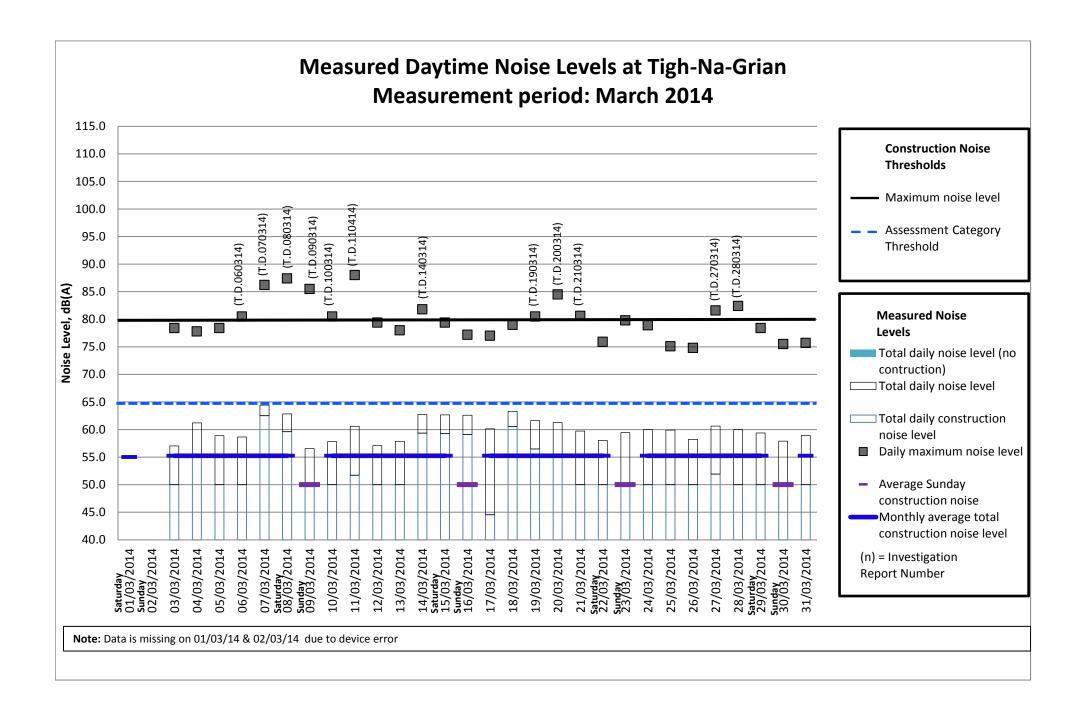


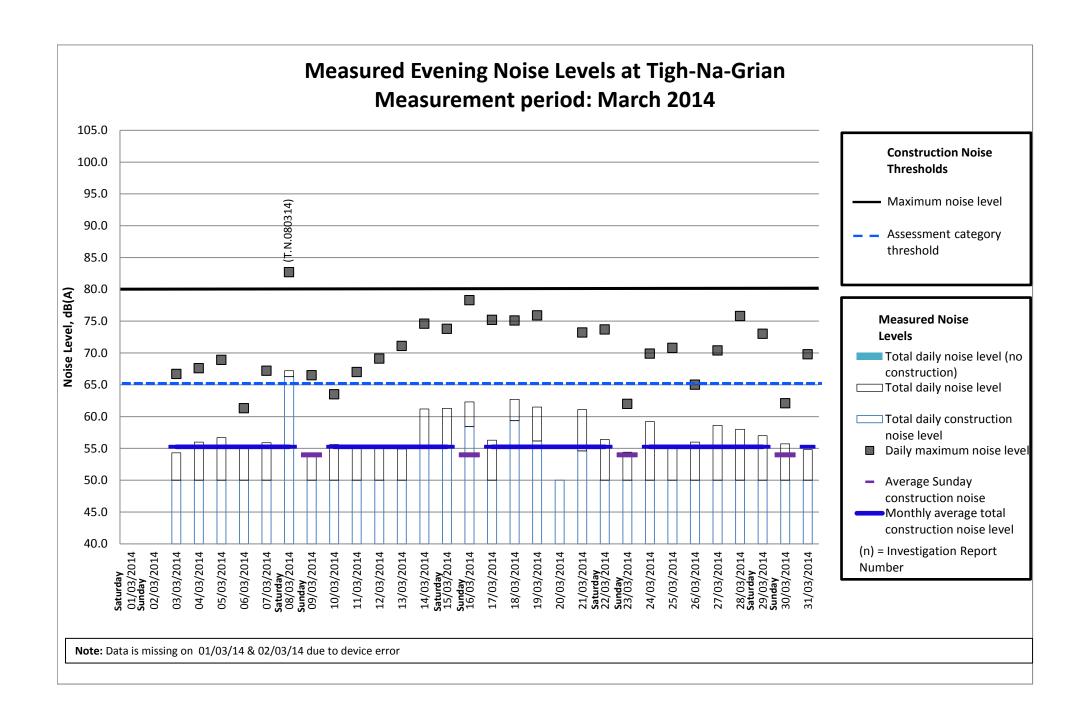
**Note:** The grey areas of the chart represent days on which no construction works have been conducted. It should be noted that the measured noise levels Mon - Fri can not be attributed to construction works due to the considerable distance (1.75 kilometers) between this monitoring location and the closest construction works.



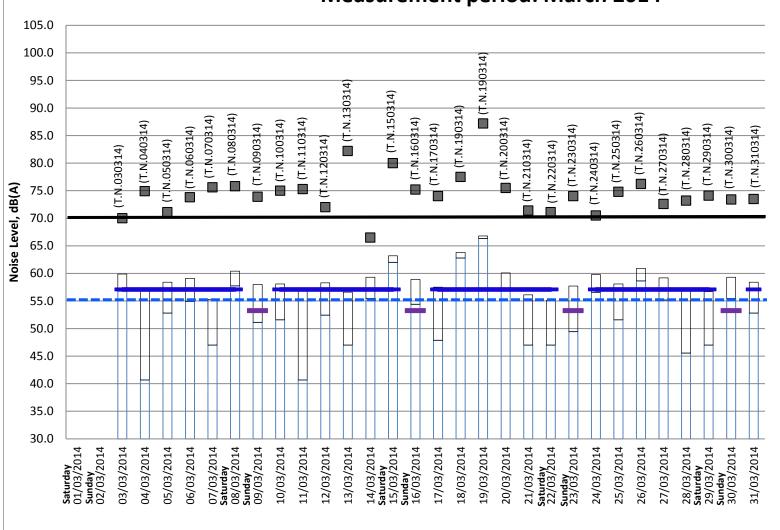


**Note:** The grey areas of the chart represent days on which no construction works have been conducted. The monthly average construction noise for Sunday has not been included as no Sunday works have been conducted at this location. Data is missing from the 17/03/14 & 18/03/14 due to device error.





## Measured Night-time Noise Levels at Tigh-Na-Grian Measurement period: March 2014



#### **Construction Noise** Thresholds

- Maximum noise level
- Assessment Category threshold

#### Measured Noise Levels

- Total daily noise level (no construction)
- ☐☐ Total daily noise level
- Total daily construction noise level
- Daily maximum noise level
- Average Sunday construction noise
- Monthly average total construction noise level
- (n) = Investigation Report Number

Note: Data is missing on 01/03/14 & 02/03/14 due to device error

