

LOCATION PLAN
SCALE 1:10000

ROUTE OPTION 1A
STRUCTURES LOCATION PLAN

Drawing status

PRELIMINARY

DMRB STAGE 2
INVERNESS TO GOLLANFIELD

Scale 1:10,000 @ A1

Jacobs No. B1557601

Client no.

A 2/10/13 DMRB Stage 2 Report

BA JF JF JF

DO NOT SCALE

Α

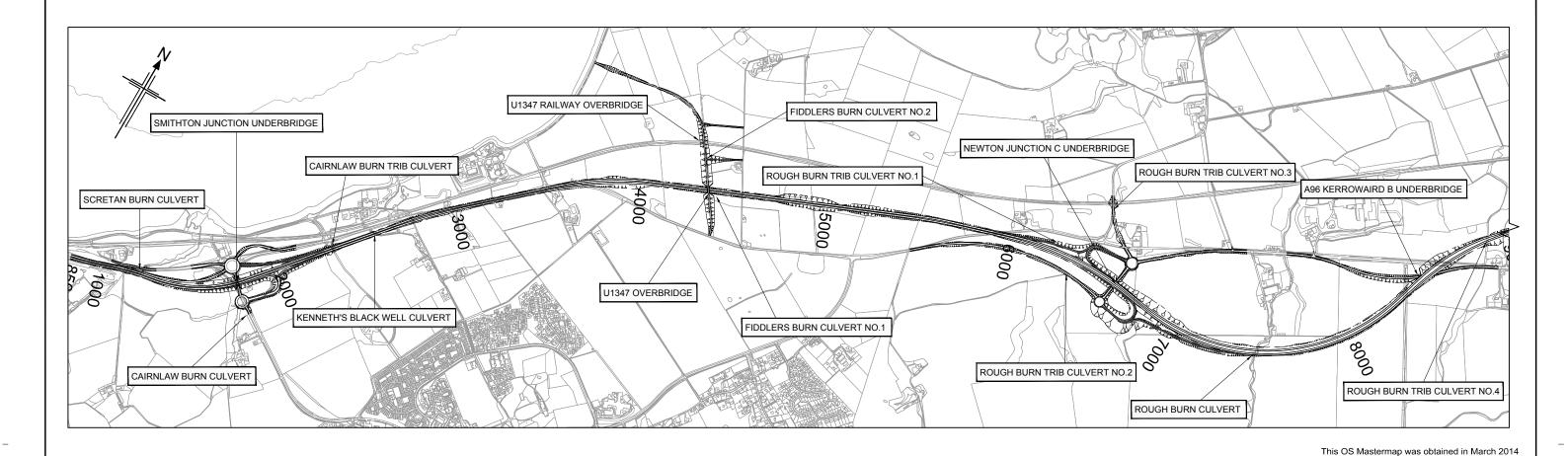
Purpose of revision Drawn Checkd Rev'd Appr

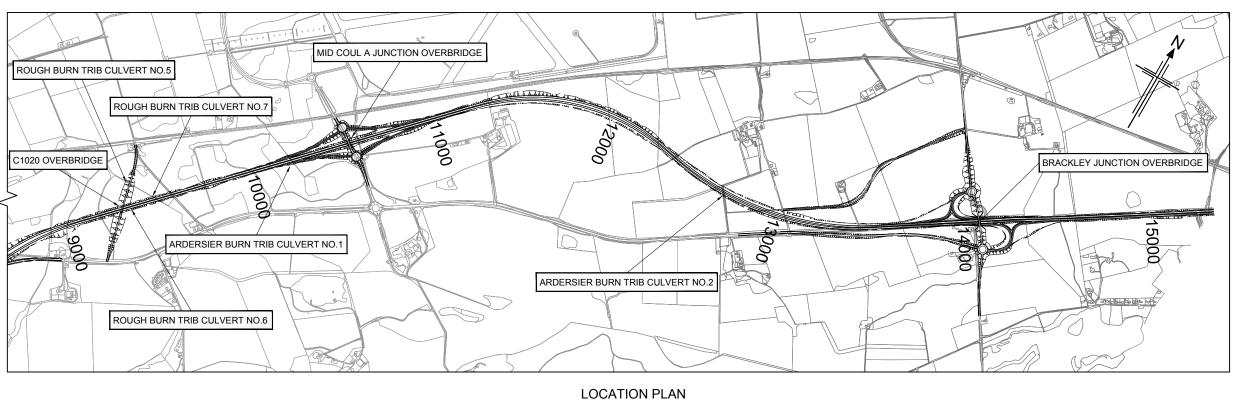
**JACOBS** 

B1557601/SLP/1100

This drawing is not to be used in whole or part other than for the intended purpose and project as defined on this drawing. Refer to the contract for full terms and conditions.

Reproduced by permission of Ordnance Survey on behalf of HMS © Crown copyright and database right 2014. All rights reserved. Ordnance Survey Licence number 100046668.





SCALE 1:10000

DUALLING
INVERNESS TO NAIF
(Incl. Naim Oppose)

and is for illustration purposes only.

DJS JF JF JF

Purpose of revision Drawn Checkd Rev'd Appr

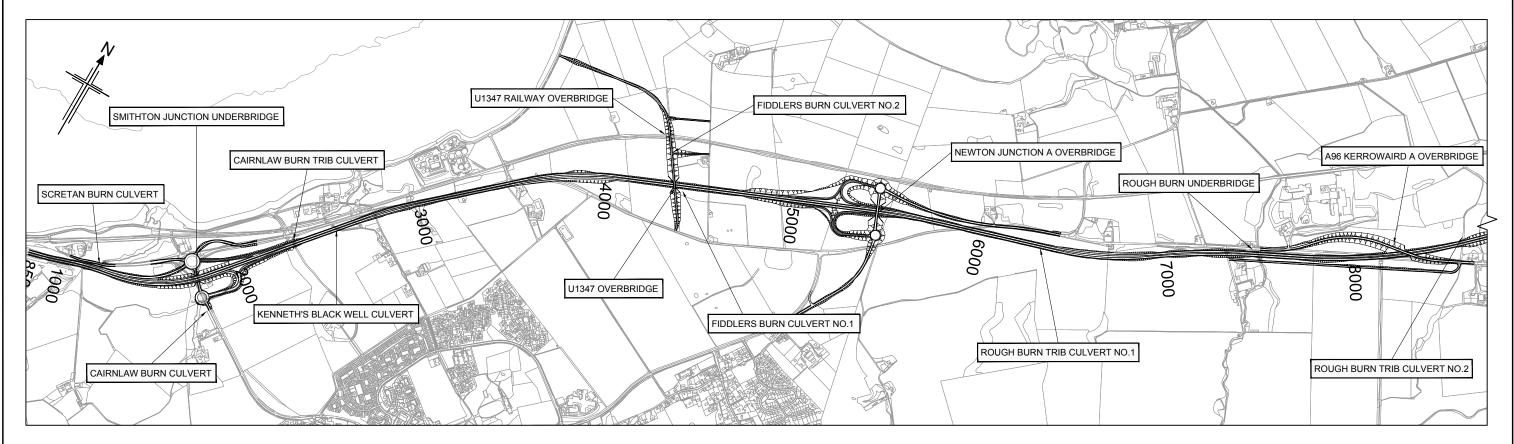
**JACOBS** 

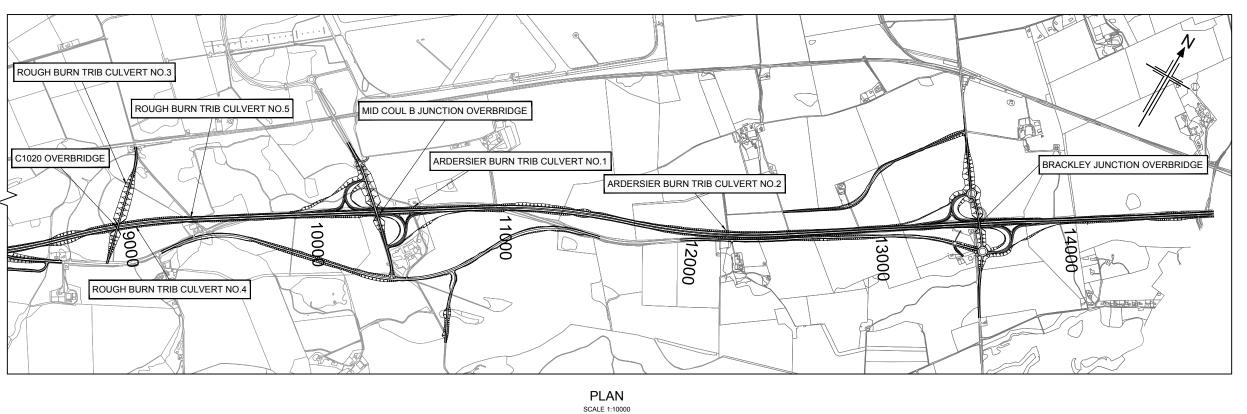
A 12/06/14 DMRB Stage 2 Report

DMRB STAGE 2
INVERNESS TO GOLLANFIELD
ROUTE OPTION 1A (MV)
STRUCTURES LOCATION PLAN


Reproduced by permission of Ordnance Survey on behalf of HMSO.
© Crown copyright and database right 2014. All rights reserved.
Ordnance Survey Licence number 100046668.

This drawing is not to be used in whole or part other than for the intended purpose and project as defined on this drawing. Refer to the contract for ful terms and conditions.





This OS Mastermap was obtained in March 2014 and is for illustration purposes only.





DMRB STAGE 2
INVERNESS TO GOLLANFIELD
ROUTE OPTION 1B

STRUCTURES LOCATION PLAN

Drawing status

PRELIMINARY

Scale 1:10,000 @ A1 DO NOT SCALE

Jacobs No. B1557601

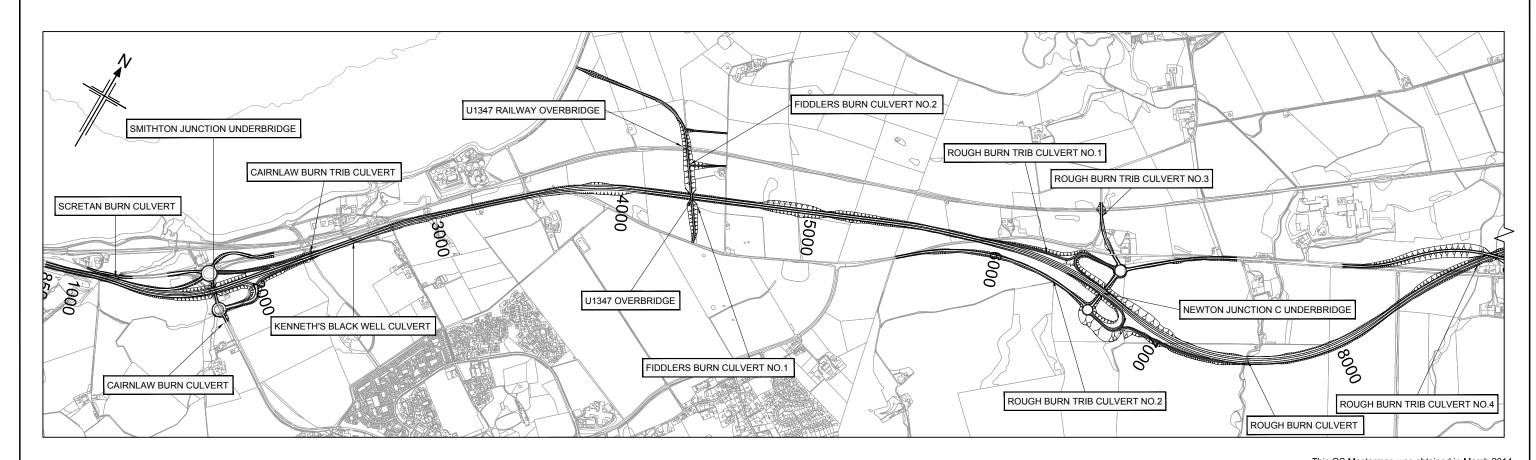
B1557601/SLP/1200

This drawing is not to be used in whole or part other than for the intended purpose and project as defined on this drawing. Refer to the contract for full terms and conditions.

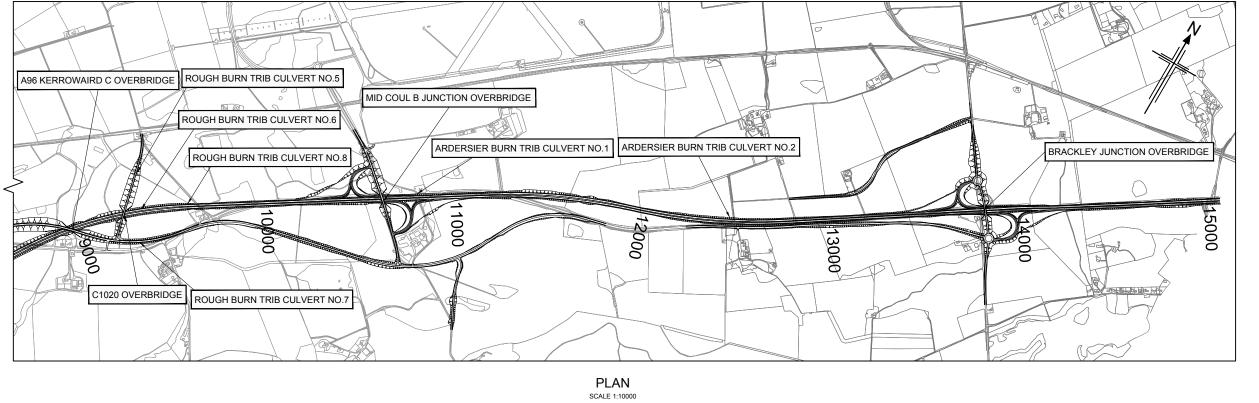
Α


Reproduced by permission of Ordnance Survey on behalf of HM
© Crown copyright and database right 2014. All rights reserved.

Ordnance Survey Licence number 100046668



This OS Mastermap was obtained in March 2014 and is for illustration purposes only.





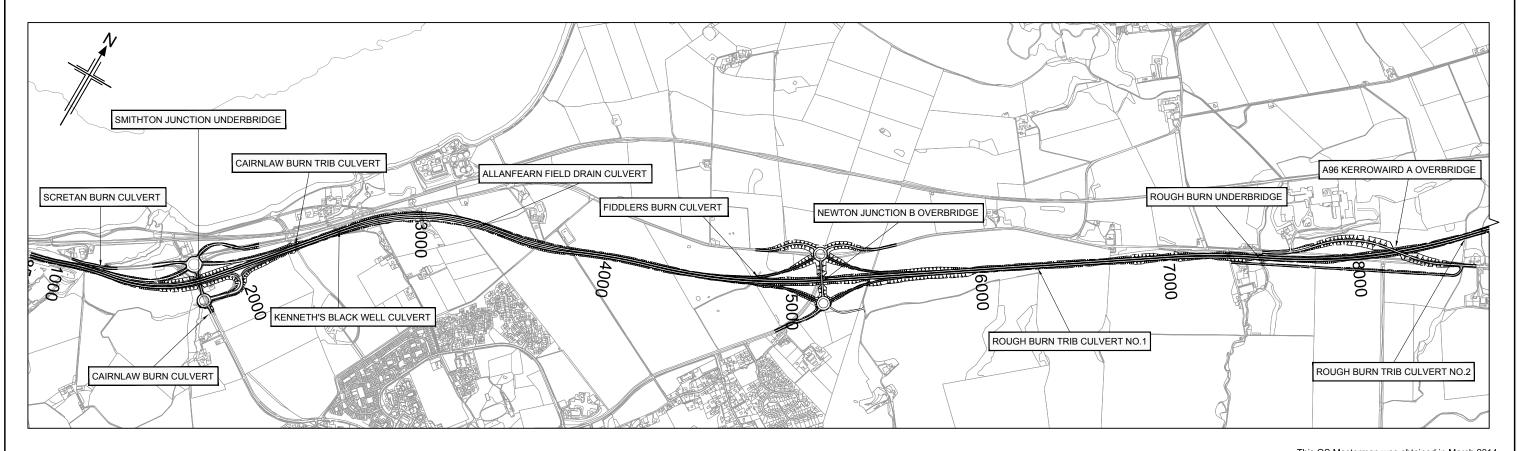


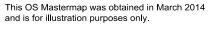
DMRB STAGE 2
INVERNESS TO GOLLANFIELD
ROUTE OPTION 1B (MV)
STRUCTURES LOCATION PLAN

Drawing status				
	PRELIMINA	RY		
Scale	1:10,000 @ A1	DO NOT SCALE		
Jacobs No.	B1557601	•		
Client no.				
Drawing number				
B155	7601/SLP/1250	Α		

Reproduced by permission of Ordnance Survey on behalf of HMSO. © Crown copyright and database right 2014. All rights reserved. Ordnance Survey Licence number 100046668.

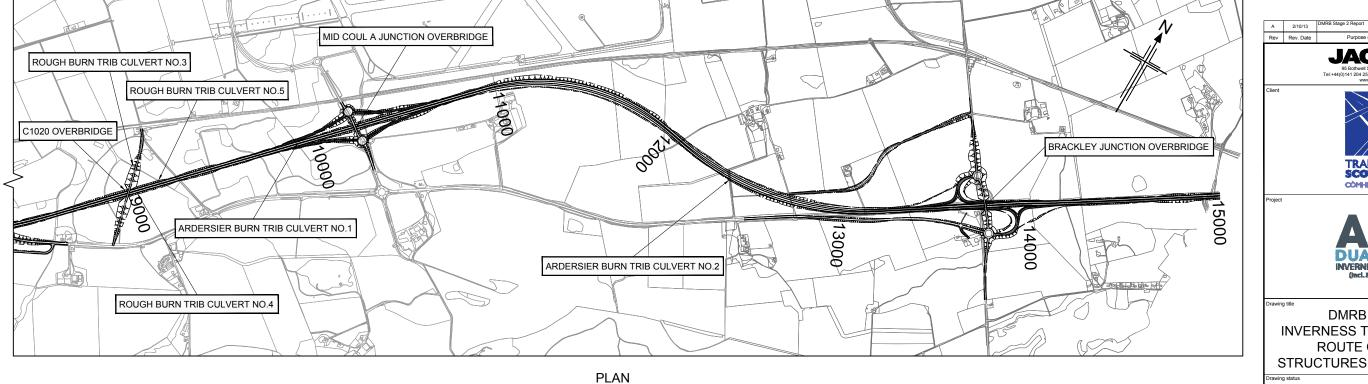
This drawing is not to be used in whole or part other than for the intended purpose and project as defined on this drawing. Refer to the contract for ful terms and conditions.





 Stage 2 Report
 BA
 JF
 JF
 JF

 Purpose of revision
 Drawn
 Checkd
 Rev'd
 Appn



SCALE 1:10000

Sebtwell St. Glasgow, G2 7HX
Tel:+44(0)141 204 2511 Fax:+44(0)141 226 3109
www.jacobs.com

Cilent

TRANSPORT
SCOTLAND
COM-DHALABA

Project



DMRB STAGE 2
INVERNESS TO GOLLANFIELD
ROUTE OPTION 1C
STRUCTURES LOCATION PLAN

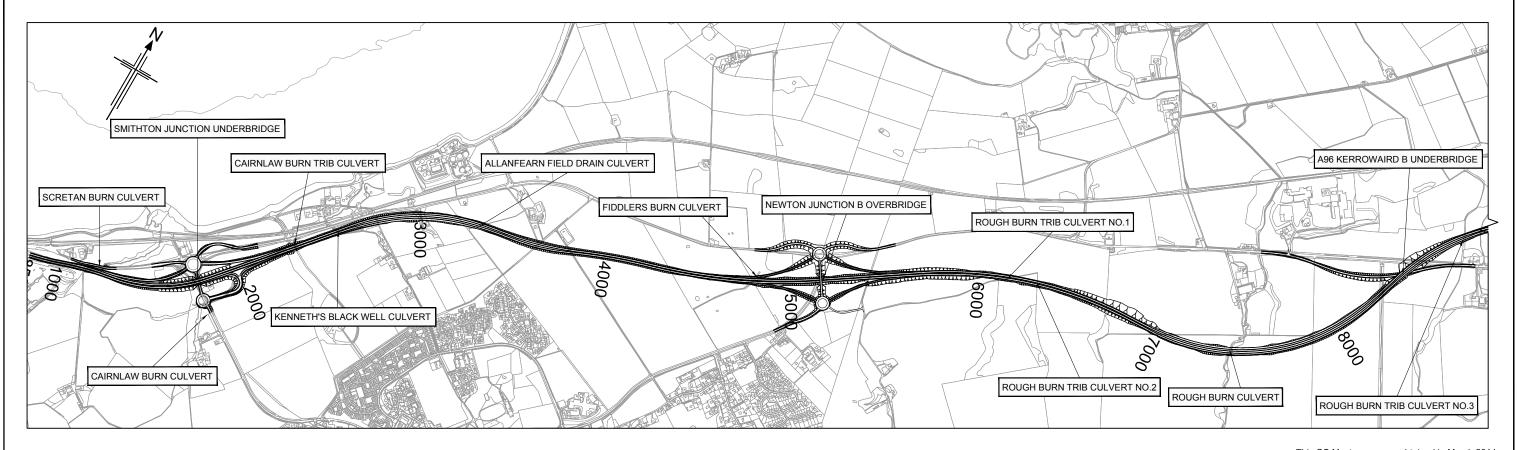
Reproduced by permission of Ordnance Survey on behalf of HMSO.
© Crown copyright and database right 2014. All rights reserved.
Ordnance Survey Licence number 100046668.

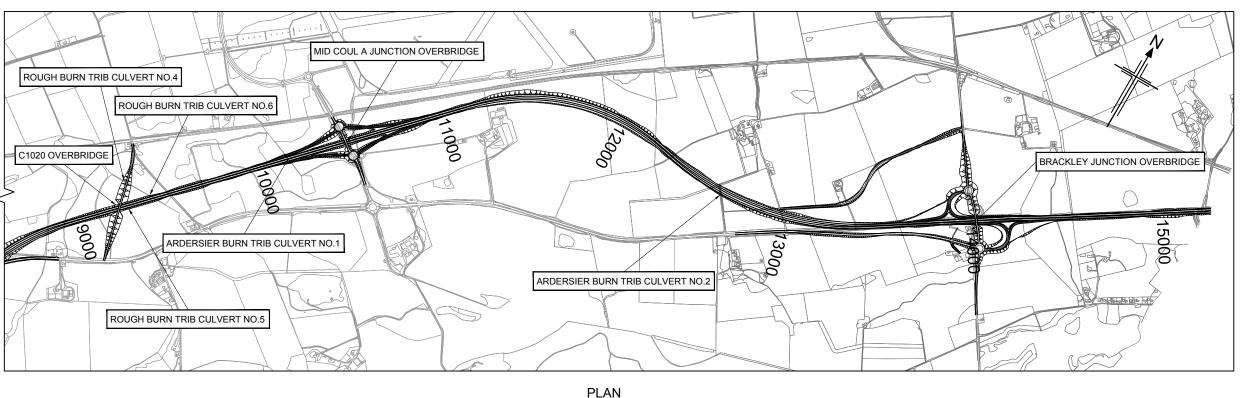
1

terms

This drawing is not to be used in whole or part other than for the intended purpose and project as defined on this drawing. Refer to the contract for ful

purpose and project as defined on this drawing. Refer to the contract for futerms and conditions.





SCALE 1:10000

This OS Mastermap was obtained in March 2014 and is for illustration purposes only.

A 2/10/13 DMRB Stage 2 Report BA JF JF JF Rev Rev Date Purpose of revision Drawn Checkd Rev'd Appr/d

JACCOBS

95 Bothwell St, Glasgow, G2 7HX
Tet+44(0)141 204 2011 Fax:+44(0)141 228 3109

Www.jacobs.com

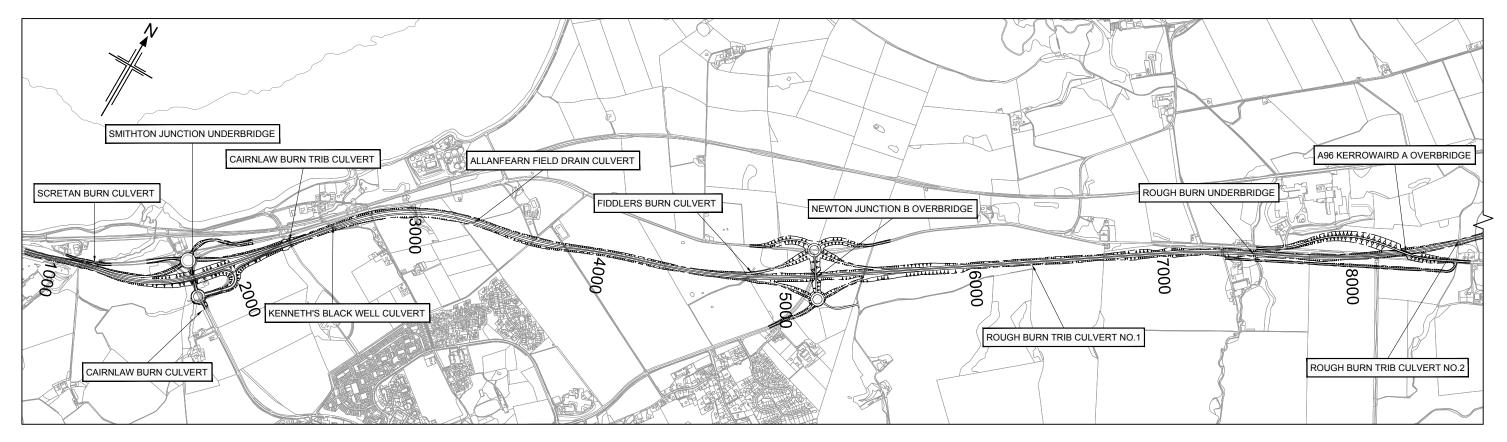
Client

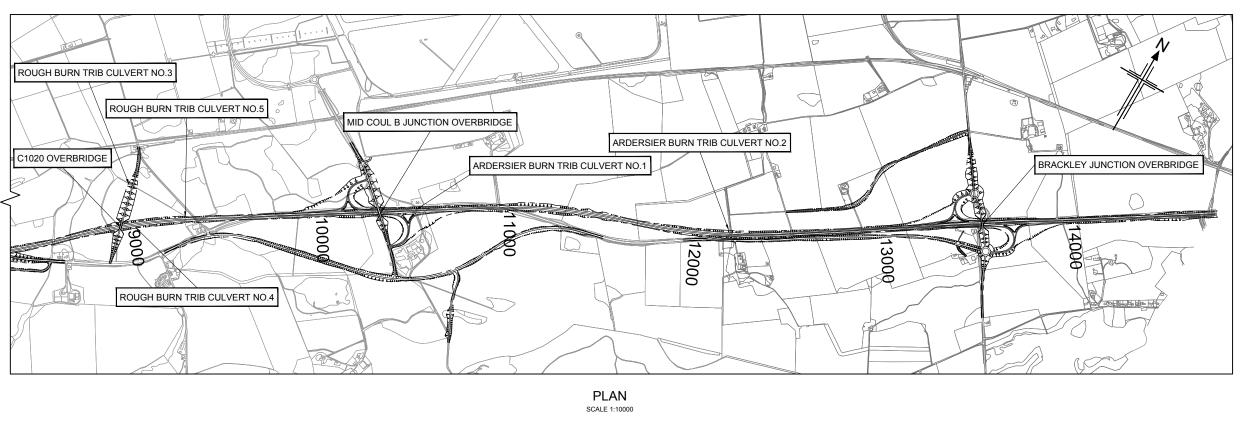
TRANSPORT
SCOTLAND
COM-DHALALBA



DMRB STAGE 2
INVERNESS TO GOLLANFIELD
ROUTE OPTION 1C (MV)
STRUCTURES LOCATION PLAN

This drawing is not to be used in whole or part other than for the intended purpose and project as defined on this drawing. Refer to the contract for full terms and conditions.





This OS Mastermap was obtained in March 2014 and is for illustration purposes only.



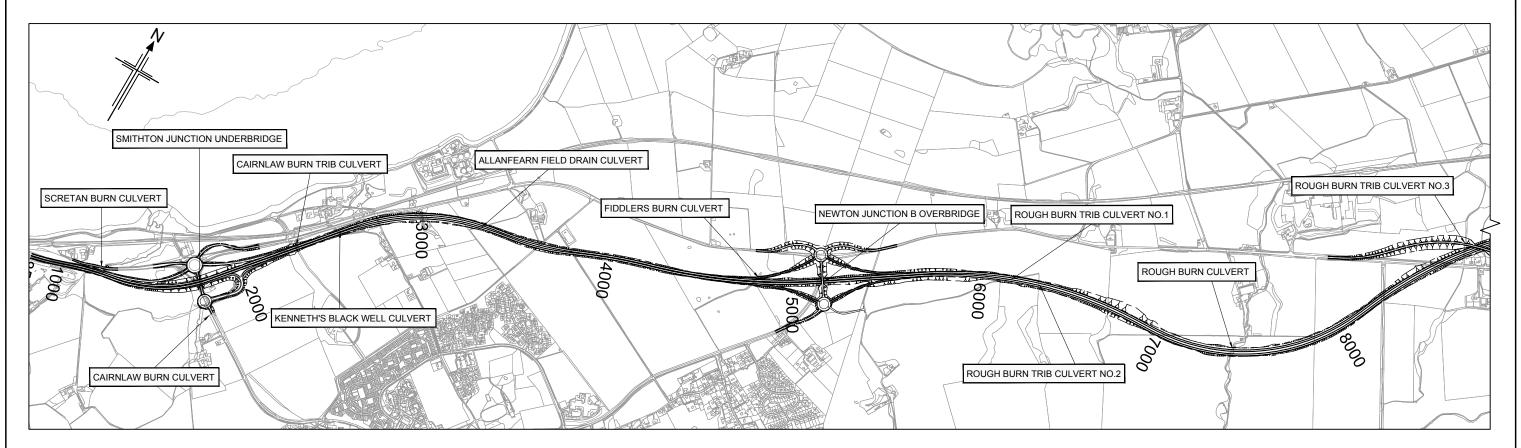


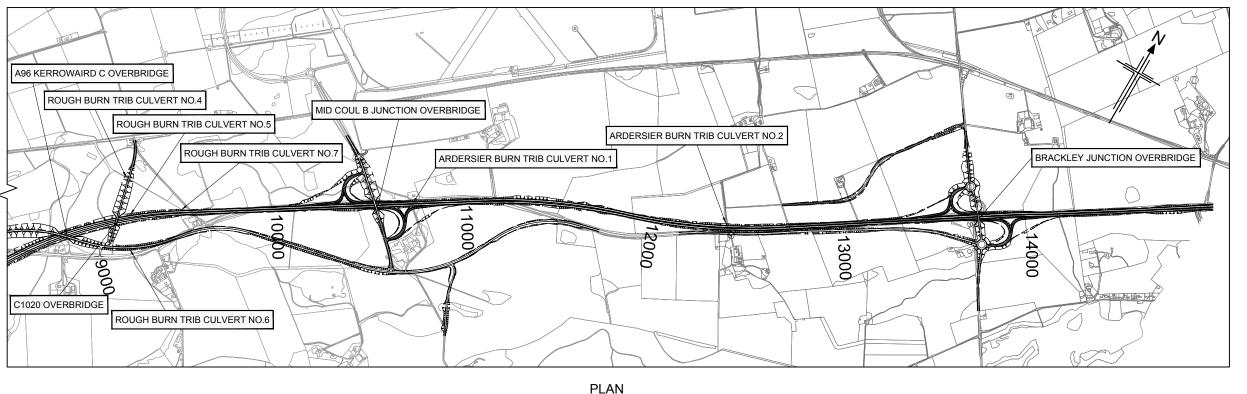
DMRB STAGE 2
INVERNESS TO GOLLANFIELD
ROUTE OPTION 1D
STRUCTURES LOCATION PLAN

Drawing status			
	PRELIMINAR	Y	
Scale	1:10,000 @ A1	DO NOT SCALE	=
Jacobs No.	B1557601		
Client no.			
Drawing number			/
B1557601/SLP/1400			

This drawing is not to be used in whole or part other than for the intended purpose and project as defined on this drawing. Refer to the contract for ful


Reproduced by permission of Ordnance Survey on behalf of HMSO © Crown copyright and database right 2014. All rights reserved. Ordnance Survey Licence number 100046668.





SCALE 1:10000

This OS Mastermap was obtained in March 2014 and is for illustration purposes only.





DMRB STAGE 2
INVERNESS TO GOLLANFIELD

ROUTE OPTION 1D (MV)
STRUCTURES LOCATION PLAN

Scale	1:10,000 @ A1	DO NOT SCALE
Jacobs No.	B1557601	<u>'</u>
Client no.		
Drawing number		
B1557601/SLP/1450		

This drawing is not to be used in whole or part other than for the intended purpose and project as defined on this drawing. Refer to the contract for full terms and conditions.