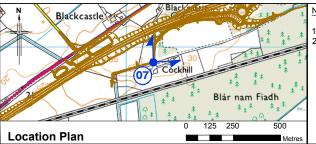


Date of photograph: 19/04/2016
Time of photograph: 12:37
OS grid reference: 283145, 853922
Viewpoint ground elevation: 33.5m
Camera height above ground level: 1.5m
Camera type: Canon EOS 5D MARK II (Full Frame)
Camera lens size: 50mm
Included angle of photograph: 87.5°



Wireline is to be used for illustrative purposes only. Images (as printed on A3 sheet) are to be viewed at approx. 27cm from the eye.

0	NOV 2016	ES Publication	VR	KS	KS	EHG
Rev	Rev. Date	Purpose of revision	Drawn	Checkd	Rev'd	Apprv'd

This drawing is not to be used in whole or part other than for the intended purpose and project as defined on this drawing. Refer to the contract for full terms and conditions.



Figure 9.7j **Environmental Statement** Viewpoint 7

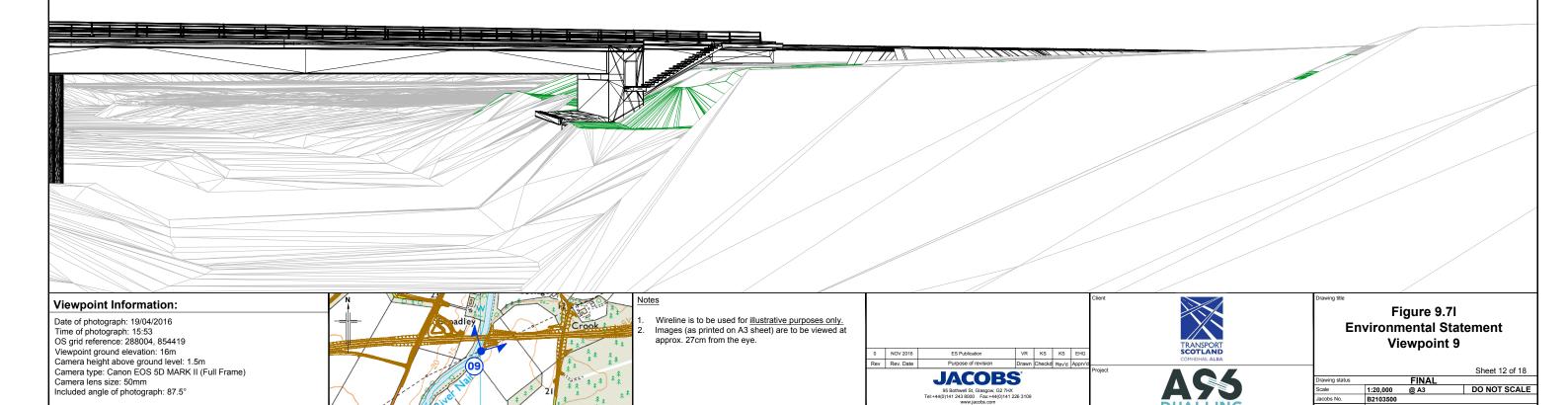
			Sheet 10	of 18
Drawing status		FINAL		
Scale	1:20,000	@ A3	DO NOT S	CALE
Jacobs No.	B2103500			
BIM no.				
Drawing number	B2103	500/EN/EI	A/DR/907j	Rev 0





Viewpoint 9 - Wireline View from Core Path NA 04.03 River Nairn

Location Plan



JACOBS

This drawing is not to be used in whole or part other than for the intended purpose and project as defined on this drawing. Refer to the contract for full terms and conditions.

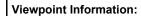
Viewpoint 9

B2103500/EN/EIA/DR/907I

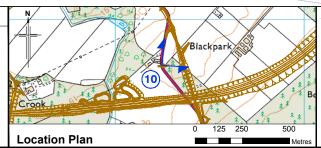
FINAL 1:20,000 @ A3







Date of photograph: 20/04/2016
Time of photograph: 11:05
OS grid reference: 289245, 854760
Viewpoint ground elevation: 20m
Camera height above ground level: 1.5m
Camera type: Canon EOS 5D MARK II (Full Frame)
Camera lens size: 50mm
Included angle of photograph: 87.5°



Notes

Wireline is to be used for <u>illustrative purposes only.</u>
 Images (as printed on A3 sheet) are to be viewed at approx. 27cm from the eye.

0	NOV 2016	ES Publication	VR	KS	KS	EHG	
Rev	Rev. Date	Purpose of revision	Drawn	Checkd	Rev'd	Apprv'd	
		JACOBS	Š				Proj
		95 Bothwell St, Glasgow, G2 7HX Tel:+44(0)141 243 8000 Fax:+44(0)141 2: www.jacobs.com	26 3109				

JACOBS

95 Bothwell St. Glasgow. G2 7HX
Tel:+44(0)141 224 3000 Fax:-44(0)141 226 3109
www.jacobs.com
This drawing is not to be used in whole or part other than for the intended purpose and project as defined on this drawing. Refer to the contract for full temperate angeltiens

[incl. Nair




S S L L ING

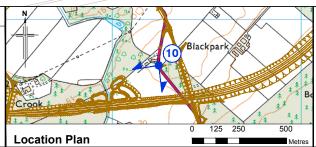
Figure 9.7m Environmental Statement Viewpoint 10 (view North-East)







Date of photograph: 20/04/2016
Time of photograph: 11:05
OS grid reference: 289245, 854760
Viewpoint ground elevation: 20m
Camera height above ground level: 1.5m
Camera type: Canon EOS 5D MARK II (Full Frame)
Camera lens size: 50mm Included angle of photograph: 87.5°




Wireline is to be used for illustrative purposes only. Images (as printed on A3 sheet) are to be viewed at approx. 27cm from the eye.

Rev	Rev. Date	Purpose of revision	Drawn	Checkd	Rev'd	Apprv'o
0	NOV 2016	ES Publication	VR	KS	KS	EHG



Figure 9.7n **Environmental Statement** Viewpoint 10 (view South-West)

Drawing number	B2103	500/EN/EI	A/DR/907n	Rev 0
BIM no.				
Jacobs No.	B2103500			
Scale	1:20,000	@ A3	DO NOT S	CALE
Drawing status	_	FINAL		
			Sheet 14	of 18





Date of photograph: 20/04/2016
Time of photograph: 10:07
OS grid reference: 291247, 856357
Viewpoint ground elevation: 14m
Camera height above ground level: 1.5m
Camera type: Canon EOS 5D MARK II (Full Frame)
Camera lens size: 50mm
Included angle of photograph: 87.5°



_ Notes


- Photomontage is to be used for <u>illustrative purposes</u>
- only.
 Images (as printed on A3 sheet) are to be viewed at approx. 27cm from the eye.

0 Rev	NOV 2016 Rev. Date	ES Publication Purpose of revision	VR	RL Checkd	KS	EHG
----------	-----------------------	-------------------------------------	----	--------------	----	-----

95 Bothwell St, Glasgow, G2 7HX Tei:+44(0)141 243 8000 Fax:+44(0)141 226 3109 www.jacobs.com DUALLING
INVERNESS TO NAIR
(incl. Nairn Bynass)

Figure 9.7o Environmental Statement Viewpoint 11

			Sheet 15	of 18
Drawing status		FINAL		
Scale	1:20,000	@ A3	DO NOT S	CALE
Jacobs No.	B2103500			
BIM no.				
Drawing number	B21035	500/FN/FI	A/DR/907o	Rev





Date of photograph: 20/04/2016
Time of photograph: 10:34
OS grid reference: 291713, 855611
Viewpoint ground elevation: 28.5m
Camera height above ground level: 1.5m
Camera type: Canon EOS 5D MARK II (Full Frame)
Camera lens size: 50mm
Included angle of photograph: 87.5°



- Photomontage is to be used for <u>illustrative purposes</u>
- only.
 Images (as printed on A3 sheet) are to be viewed at approx. 27cm from the eye.

JACOBS



Figure 9.7p Environmental Statement Viewpoint 12

			Sheet 16	of 18
Drawing status		FINAL		
Scale	1:20,000	@ A3	DO NOT S	CALE
Jacobs No.	B2103500			
BIM no.				
Drawing number	B21035	500/EN/EI	A/DR/907p	Rev 0

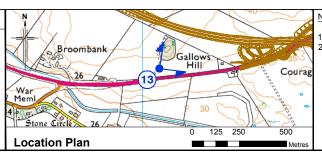
www.gacoes.com

This drawing is not to be used in whole or part other than for the intended purpose and project as defined on this drawing. Refer to the contract for full terms and conditions.





Date of photograph: 19/04/2016
Time of photograph: 18:47
OS grid reference: 293089, 855538
Viewpoint ground elevation: 34m
Camera height above ground level: 1.5m
Camera type: Canon EOS 5D MARK II (Full Frame)
Camera lens size: 50mm
Included angle of photograph: 87.5°



Note

Wireline is to be used for <u>illustrative purposes only.</u> Images (as printed on A3 sheet) are to be viewed at approx. 27cm from the eye.

NOV 2016	ES Publication	VR	KS	KS	EHG
Rev. Date	Purpose of revision	Drawn	Checkd	Rev'd	Apprv'o

95 Bothwell St. Glasgow. G2 7HX
Tel:+44(0)141 243 8000 Fax:+44(0)141 226 3109
www.jacobs.com
This drawing is not to be used in whole or part other than for the intended purpose and project as defined on this drawing. Refer to the contract for full terms and conditions.

TRANSPORT SCOTLAND COMHIDHAIL ALBA

Figure 9.7q Environmental Statement Viewpoint 13

96 Bothwell St. Glasgow, G2 7HX
(V)(141 243 8000 Farc-44(V)(41 226 3109
www.jacobs.com
used in whole or part other than for the intended
sefficient on this drawing. Refer to the contract for full

