

Contractor



DRAGADOS | AMERICAN BRIDGE INTERNATIONAL HOCHTIEF | MORRISON CONSTRUCTION

Project

# FORTH REPLACEMENT CROSSING

Document title

# AIR QUALITY MONITORING REPORT MAY 2017

00	09/06/2017	First revision	SWR	DCK	DCK
Rev	Rev. Date	Purpose of revision	Made	Checked	Reviewed

Document status

# FOR REVIEW

REP-00324		00	
Document number		Rev	
Initials: SWR	Initials: David Clark		
Made by Steven Westwater	Checked By: David Clark		

This document is intellectual property of FCBC Construction JV. Copying, distribution, usage, and information on contents of this are forbidden unless explicitly authorized.



## **Distribution**

Name	Email Address	Copy Sent (Y/N)
Michael Martin	Michael.martin@fcbcjv.co.uk	



# **Contents**

- 1. Introduction
- 2. Monitoring Equipment and Locations
- 3. Air Quality Monitoring Results
  - 3.1. Automatic Light Scatter Meter Particulate Matter Monitoring Results
  - 3.2. Total Suspended Particle Results
  - 3.3. Frisbee Dust Deposition Results
  - 3.4. Daily Dust Log and Weekly Environmental Inspections

# **Appendices:**

**Appendix A: Particulate Matter Results** 

**Appendix B: Total Suspended Particle Results** 

**Appendix C: Frisbee Dust Deposition Results** 

**Appendix D: Daily Dust Log Summary** 



HOCHTIEF | MORRISON CONSTRUCTION

### 1. INTRODUCTION

- 1.1. Air quality monitoring is being undertaken by FCBC during the construction of the Forth Replacement Crossing and the associated road network. This report details the air quality monitoring that is currently being undertaken across the site and presents the monitoring results for May 2017.
- 1.2. Air quality monitoring during this period has been undertaken in accordance with the Code of Construction Practice (CoCP) and the Dust and Air Quality Management Plan (DAQMP) contained within the Environmental Management Plan (EMP).



#### 2. MONITORING EQUIPMENT AND LOCATIONS

- 2.1. Air quality is being monitored on site using both automatic light scatter dust meters and Frisbee gauge dust deposition monitoring. Twelve Frisbee gauges are currently set up at sensitive locations across the site to measure dust deposition rates (Figure 1). Seven automatic light scatter meters have also been installed at various sensitive locations to measure real time particulate matter (PM<sub>10</sub>) concentrations and the Total Suspended Particle (TSP) concentrations (Figure 2). These meters are calibrated annually. Table 1 lists the air quality monitoring equipment present at each monitoring location, including the date it was installed.
- 2.2. Light scatter type monitoring equipment have been selected as a site monitoring tool to create a live network which assesses the levels of fugitive particulate matter, principally airborne dust. These monitors require less space, maintenance and power than other real time monitors such as a Tapered Element Oscillating Microbalance (TEOM) which is used and designed to measure particulate levels to exceedingly high standards, including measuring long-term compliance to statutory limits. Light scatter meters are more practicable to deploy. However, the meters do generally record levels higher than those measured by the TEOM. The meters can also be affected by atmospheric moisture content which further increases reported levels. Accordingly, any elevations of statutory limits should be treated as precautionary exceedances. The monitors are reliable for on-site monitoring and the establishment of action thresholds to ensure unforeseen activities generating significant dust are identified and suitably controlled. Light scatter meters are becoming the construction and waste industries norm for particulate dust monitoring.



- 2.3. In association with air quality monitoring across the site, temperature and relative humidity are also continually measured by the light scatter meters at Inchgarvie Lodge and Clufflat Brae. Weather stations, located at the sound level meters at Echline, Linn Mill and Whinnyhill (these are adjacent to the light scatter meters at these monitoring locations), record weather data including; temperature, relative humidity, wind speed and wind direction.
- 2.4. In addition to the fixed monitoring equipment used at sensitive locations across the site, a daily dust log for both the North and South sites has been kept by the FCBC Environmental Department. This daily dust inspection is used to identify any dust occurring as a result of construction works and to determine if any actions are required. This log also provides a visual record of the weather conditions at the time of the inspection, including conditions that can affect readings, such as fog.
- **2.5.** Frequent environmental site inspections are also undertaken by members of the FCBC Environmental Department. These inspections include a dust check to assess the following:
  - dust levels on site;
  - suppression/dampening down; and
  - transportation of materials.





Figure 1: Example of an Installed Frisbee Gauge Meter



Figure 2: Example of an installed Automatic Light Scatter Dust Meter



# **Table 1: Air Quality Monitoring Locations**

Ref:	Monitoring Location	Monitoring Equipment	Installation Date	Construction Activities in May
		Frisbee	21/03/12	Earthworks/Fill Placement      Didneyworks Tarrent III
M1	Whinny Hill	Automatic light scatter meter	16/02/12	Bridge works at Ferrytoll     Main carriageway roadworks
M7	Butlaw Fisheries	Frisbee	05/10/11	<ul> <li>AVS concrete works</li> <li>Waterproofing on deck</li> <li>Wind shield installation</li> <li>Scour protection</li> <li>Bridge deck works</li> </ul>
M8	Barracks West	Frisbee	31/08/11	<ul> <li>AVS concrete works</li> <li>Waterproofing on deck</li> <li>Wind shield installation</li> <li>Scour protection</li> <li>Bridge deck works</li> </ul>
		Frisbee		<ul><li>Minor main carriageway works</li><li>SUDS detention basin works</li><li>AVS concrete works on deck</li></ul>
M10	Inchgarvie Lodge	Automatic light scatter meter	17/10/11	<ul> <li>Waterproofing on deck</li> <li>Wind shield installation</li> <li>Scour protection</li> <li>Bridge deck works</li> <li>South abutment works</li> <li>Cycle Track</li> </ul>
	Frisbee		22/08/11	<ul><li>Minor main carriageway works</li><li>SUDS detention basin works</li><li>AVS concrete works on deck</li></ul>
M11	Linn Mill	Automatic light scatter meter	06/12/11	<ul> <li>Waterproofing on deck</li> <li>Wind shield installation</li> <li>Scour protection</li> <li>Surfacing access track at Linn Mill</li> <li>Bridge deck works</li> <li>South abutment works</li> </ul>
M12	Clufflat	Frisbee	29/08/11	Minor main carriageway works
		Frisbee	21/09/11	SUDS detention basin works     AVS concrete works on deck
M13	Clufflat Brae	Automatic light scatter meter	24/10/11	<ul> <li>Waterproofing on deck</li> <li>Wind shield installation</li> <li>Scour protection</li> <li>Bridge deck works</li> <li>South abutment works</li> <li>Cycle Track</li> </ul>

Page 8 of 15



M14	Springfield	Frisbee	15/08/11	Cycle Track
M15 Echline		Frisbee	16/08/11	Cycle Track
IVITS		Automatic light scatter meter	10/11/11	
	Scotstoun	Frisbee	07/09/11	Tid in Aminatal made
M16		Automatic light scatter meter	14/02/12	Tidying / reinstatement works
		Frisbee	29/08/11	
M17	Dundas Home Farm	Automatic light scatter meter	23/02/12	Tidying / reinstatement works
Mag	Nouton	Frisbee	22/08/11	a Nama
M18	Newton	TEOM	23/05/12	• None

#### 3. AIR QUALITY MONITORING RESULTS

## 3.1. Automatic Light Scatter Dust Meter Monitoring Results

- 3.1.1. Light scatter results for May 2017 have been presented in a monthly chart; this can be found in Appendix A. Results show that the PM<sub>10</sub> levels generally follow a similar pattern throughout the month with the exception of Linn Mill where a higher result is recorded for 6<sup>th</sup> May, in addition to an exceedance for the 11<sup>th</sup> and 12<sup>th</sup>May. This exceedance is likely to be caused by the laying of type 1 material in preparation for surfacing the access road from the south side office down to the South Abutment. Due to the access road being closed to carry out the works the bowser was unable to gain access to this area to suppress dust emissions.
- 3.1.2. The  $PM_{10}$  results have also been compared to the daily mean results obtained from the TEOM air quality monitoring stations located in Newton, Rosyth, and Broxburn, and from the TEOM FDMS station  $Page\ 9\ of\ 15$



located at Queensferry Road and St Leonards, Edinburgh (an urban background site). The TEOM at Newton was installed by West Lothian Council, facilitated by FCBC, during January 2012. The comparison between the light scatter and TEOM results demonstrates that both sets of results generally follow the same pattern throughout the month, with the exception of the elevated result at Linn Mill noted in 3.1.1 where  $PM_{10}$  levels were higher than the TEOM levels.

### 3.2. Total Suspended Particles

3.2.1. The TSP results for May 2017 have been presented in a monthly chart; this can be found in Appendix B. The TSP levels at monitoring locations during May were found to be generally low and all within the threshold. All locations across the site were found to follow a similar pattern to that observed for PM<sub>10</sub> levels, with the most notable increase occurring at Linn Mill on the 11<sup>th</sup> and 12<sup>th</sup> June as described in 3.1.1.

## 3.3. Frisbee Dust Deposition Results

- **3.3.1.** The Frisbee dust deposition results for May 2017 have been presented in a chart and can be found in Appendix C. Two collections were made in May; these occurred on the 3<sup>rd</sup> and 24<sup>th</sup> May 2017.
- **3.3.2.** The site action level for the dust deposition rate has been set at 250 mg/m²/day. Exceedances of this level are treated as a potential incident and a review of the works in the vicinity of the site is instigated. A lower site review level has been set at 140 mg/m²/day. Where concentrations exceed the lower review threshold the site works are reviewed to ensure good practice is implemented; it is essentially a warning that additional controls may be required.
- **3.3.3.** During May there were no exceedances of either the site review or action levels.

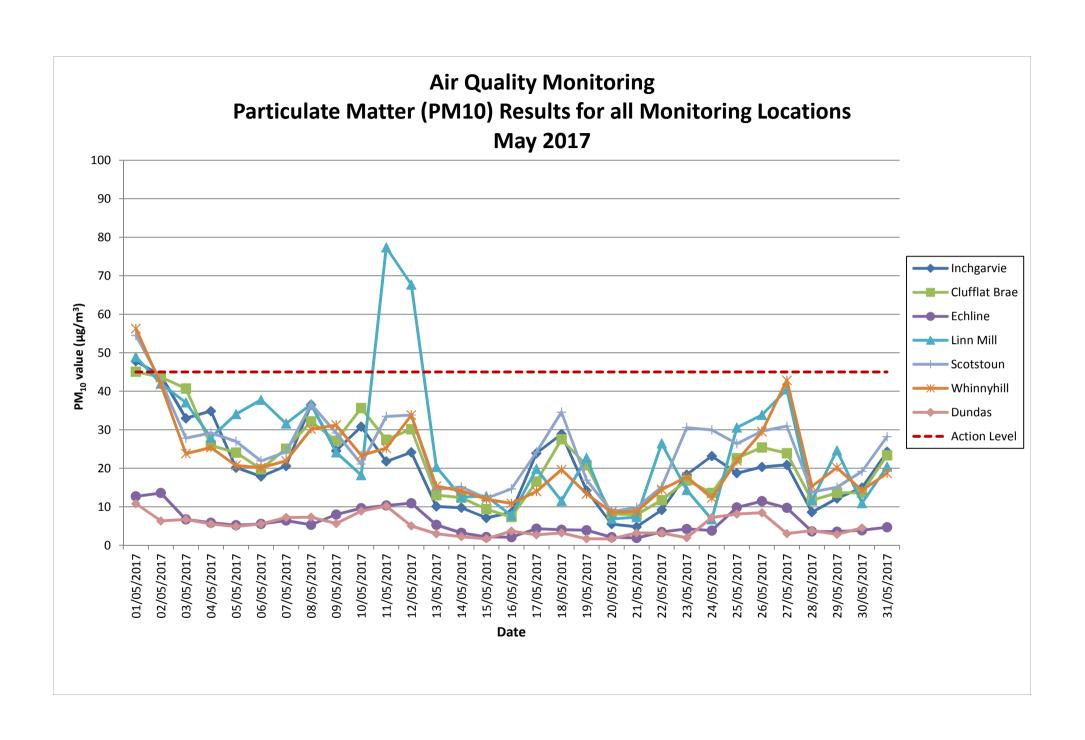


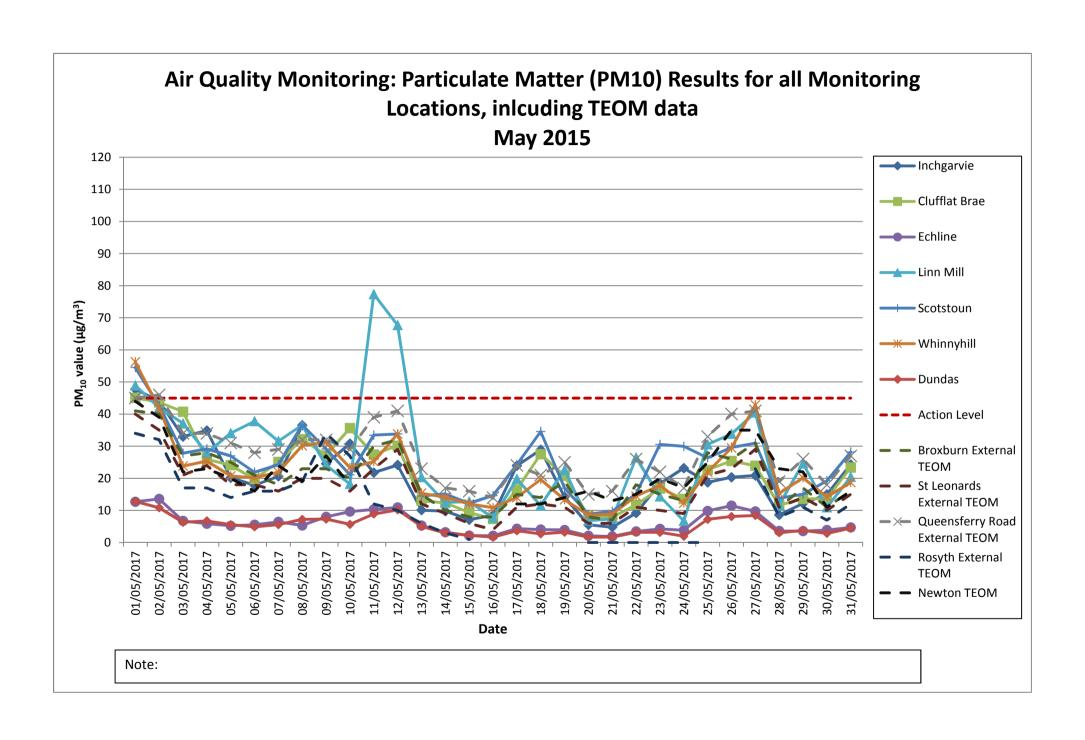
# 3.4. Daily Dust Log and Environmental Inspections

- **3.4.1.** A summary of the daily dust log for May can be found in Appendix D.
- **3.4.2.** During this period, full environmental inspections were also undertaken across the site and covered areas where works were being carried out.
- **3.4.3.** As noted in 3.1.1 there were exceedances registered on the 11<sup>th</sup> and 12<sup>th</sup> May at Linn Mill. These incidents were investigated by the environmental team. Due to the access track being closed to carry out the works it was not possible for a bowser to get access to this area to suppress the dust.



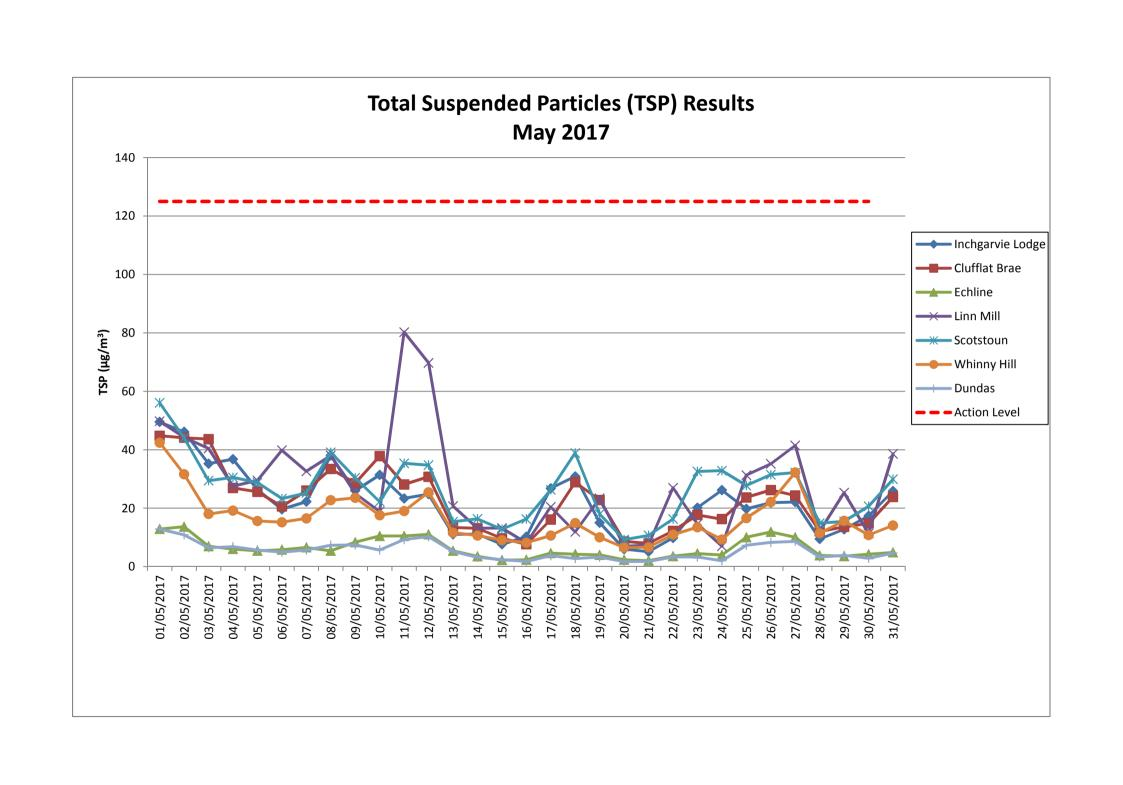
**APPENDIX A: LIGHT SCATTER METER RESULTS** 








**APPENDIX B: TOTAL SUSPENDED PARTICLES** 





**APPENDIX C: FRISBEE GAUGE RESULTS** 





**APPENDIX D: DAILY DUST LOG** 

# Daily Dust Log - North - May 2017

DATE	LOCATION	WIND	WIND DIRECTION	GROUND SURFACE	VISIBLE DUST	DUST DUE TO WORKS (if applicable)	CAUSES OF DUST (if applicable)	COMMENTS AND ACTIONS
01/05/2017	N	LIGHT	W	DRY				
02/05/2017	N	LIGHT	W	DRY				
03/05/2017	N	LIGHT	W	DRY				
04/05/2017	N	LIGHT	W	DRY				
05/05/2017	N	LIGHT	W	DRY				
06/05/2017								
07/05/2017								
08/05/2017	N	LIGHT	NW	DRY				
09/05/2017	N	LIGHT	SE	DRY				
10/05/2017	N	LIGHT	SE	DRY				
11/05/2017	N	LIGHT	W	DRY				
12/05/2017	N	LIGHT	SW	DRY				
13/05/2017								
14/05/2017								
15/05/2017	N	LIGHT	SE	DAMP				
16/05/2017	N	LIGHT	E	WET				
17/05/2017	N	LIGHT	SE	DRY				
18/05/2017	N	LIGHT	S	DRY				
19/05/2017	N	LIGHT	S	DRY				
20/05/2017								
21/05/2017								
22/05/2017	N	LIGHT	SW	WET				
23/05/2017	N	LIGHT	SE	DRY				
24/05/2017	N	LIGHT	SE	DAMP				
25/05/2017	N	LIGHT	SW	DRY				
26/05/2017	N	LIGHT	SW	DRY				
27/05/2017								
28/05/2017								
29/05/2017	N	LIGHT	W	DAMP				
30/05/2017	N	LIGHT	S	DAMP				
31/05/2017	N	LIGHT	SW	DRY				

# Daily Dust Log - South - May 2017

							5 Journ May 20	
DATE	LOCATION	WIND	WIND DIRECTION	GROUND SURFACE	VISIBLE DUST	DUST DUE TO WORKS (if applicable)	CAUSES OF DUST (if applicable)	COMMENTS AND ACTIONS
01/05/2017	S	LIGHT	W	DRY				
02/05/2017	S	LIGHT	W	DRY				
03/05/2017	S	LIGHT	W	DRY				
04/05/2017	S	LIGHT	S	DRY				
05/05/2017	S	LIGHT	S	DRY				
06/05/2017								
07/05/2017								
08/05/2017	S	LIGHT	NW	DRY				
09/05/2017	S	LIGHT	SE	DRY				
10/05/2017	S	LIGHT	SE	DRY				
11/05/2017	S	LIGHT	W	DRY	Υ	Y	Laying of Typer 1	Due to restricted access to area then the bowser could not gain access to this area
12/05/2017	S	LIGHT	S	DRY	Υ	Y	material on acces track	bue to restricted access to area trien the bowser could not gain access to this area
13/05/2017								
14/05/2017								
15/05/2017	S	LIGHT	S	DAMP				
16/05/2017	S	LIGHT	Е	WET				
17/05/2017	S	LIGHT	SE	DRY				
18/05/2017	S	LIGHT	S	DRY				
19/05/2017	S	LIGHT	S	DRY				
20/05/2017								
21/05/2017								
22/05/2017	S	LIGHT	SW	WET				
23/05/2017	S	LIGHT	SE	DRY				
24/05/2017	S	LIGHT	SE	DAMP				
25/05/2017	S	LIGHT	SW	DRY				
26/05/2017	S	LIGHT	SW	DRY				
27/05/2017								
28/05/2017								
29/05/2017	S	LIGHT	W	DAMP				
30/05/2017	S	LIGHT	Е	DAMP				
31/05/2017	S	LIGHT	SW	DRY				