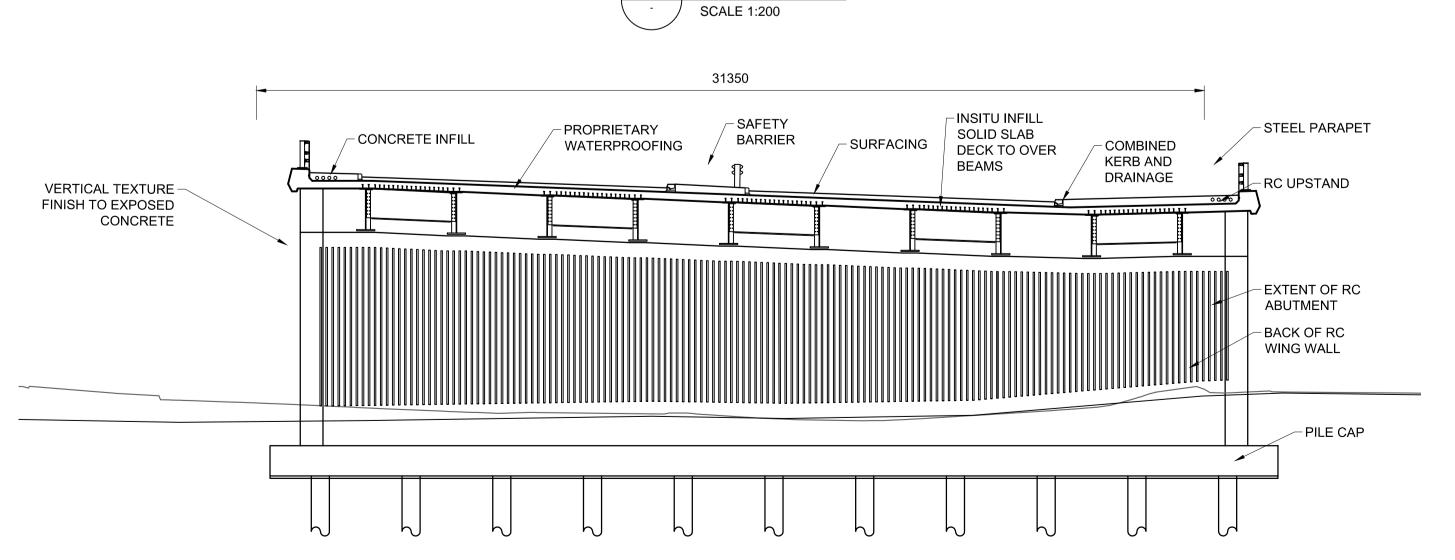


SCALE 1:500



ELEVATION

SECTION SCALE 1:125

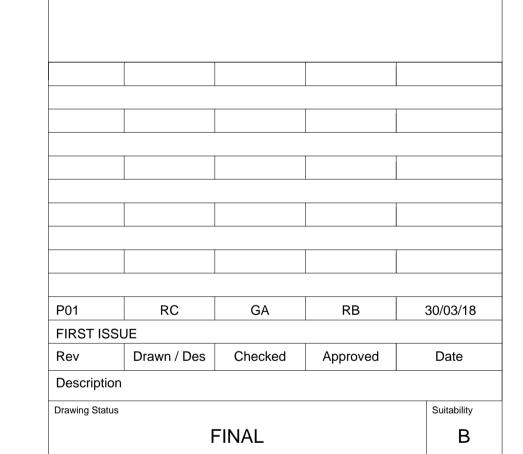


1. THIS DRAWING IS TO BE READ IN CONJUNCTION WITH THE ENVIRONMENTAL STATEMENT.

2. THE DRAWING IS A STAGE 3 GENERAL ARRANGEMENT

DRAWING AND MAY BE SUBJECT TO CHANGE.

EXISTING WATERCOURSES & STREAMS







ATKINS mouchel

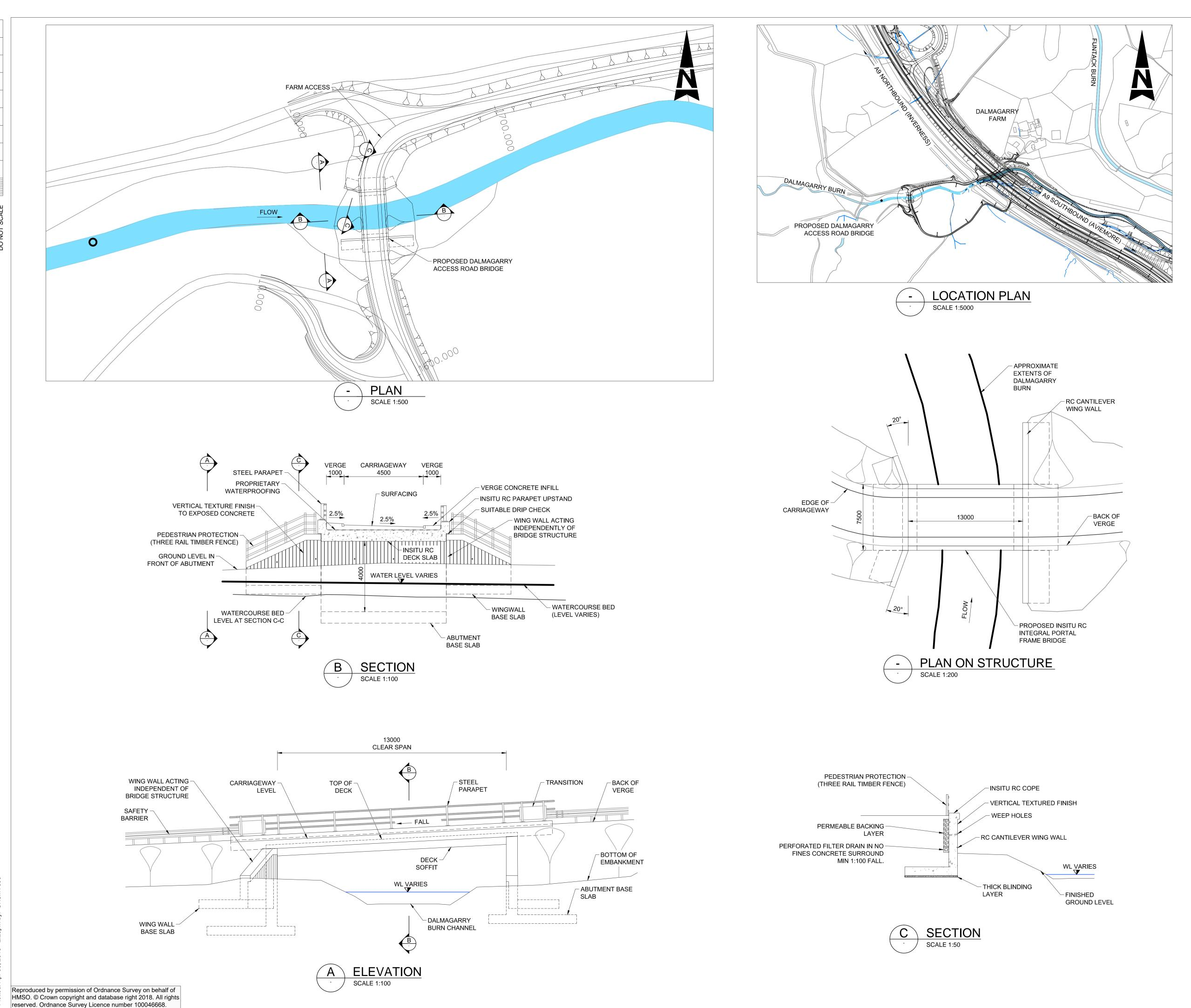
P01

FIGURE 5.7A DALMAGARRY BRIDGE INDICATIVE ADDANGEMENT

	NDICATIV	E ARRANGEMENT				
Scale	Designed / Drawn	Checked	Approved	Authorised		
AS SHOWN	RC	GA	RB	SB		
Original Size A1	Date 30/03/18	Date 30/03/18	Date 30/03/18	Date 30/03/1		
Drawing Number				Revision		

A9P12 - AMJ - HGN -A_MLDAL_ST - DR - ST - 0003

Reproduced by permission of Ordnance Survey on behalf of HMSO. © Crown copyright and database right 2018. All rights reserved. Ordnance Survey Licence number 100046668.



LOCATION PLAN (SCALE N.T.S)

- 1. ALL DIMENSIONS ARE IN MILLIMETRES UNLESS STATED
- 2. THIS DRAWING IS TO BE READ IN CONJUNCTION WITH THE ENVIRONMENTAL STATEMENT.
- 3. THIS DRAWING IS A STAGE 3 GENERAL ARRANGEMENT AND IS SUBJECT TO CHANGE.

EXISTING WATER COURSES & STREAMS

P01 GΑ RB 30/03/18 RC FIRST ISSUE Drawn / Des Checked Approved Rev Date Description

Drawing Status Suitability FINAL В





ATKINS mouchel

FIGURE 5.7B A9 ARB 1260 DALMAGARRY ACCESS ROAD BRIDGE INDICATIVE ARRANGEMENT

Scale	Designed / Drawn	Checked	Approved	Authorised
1:1	RC	GA	RB	SB
Original Size	Date	Date	Date	Date
A1	30/03/18	30/03/18	30/03/18	30/03/18
Drawing Number	_			Revision
Project	Origina	tor	Volume	
	D ∩1			

A_MLDAL_ST - DR - ST - 0001

Location Type Role Number

