

Figure 8.1: Affected Roads as Identified Using DMRB Screening





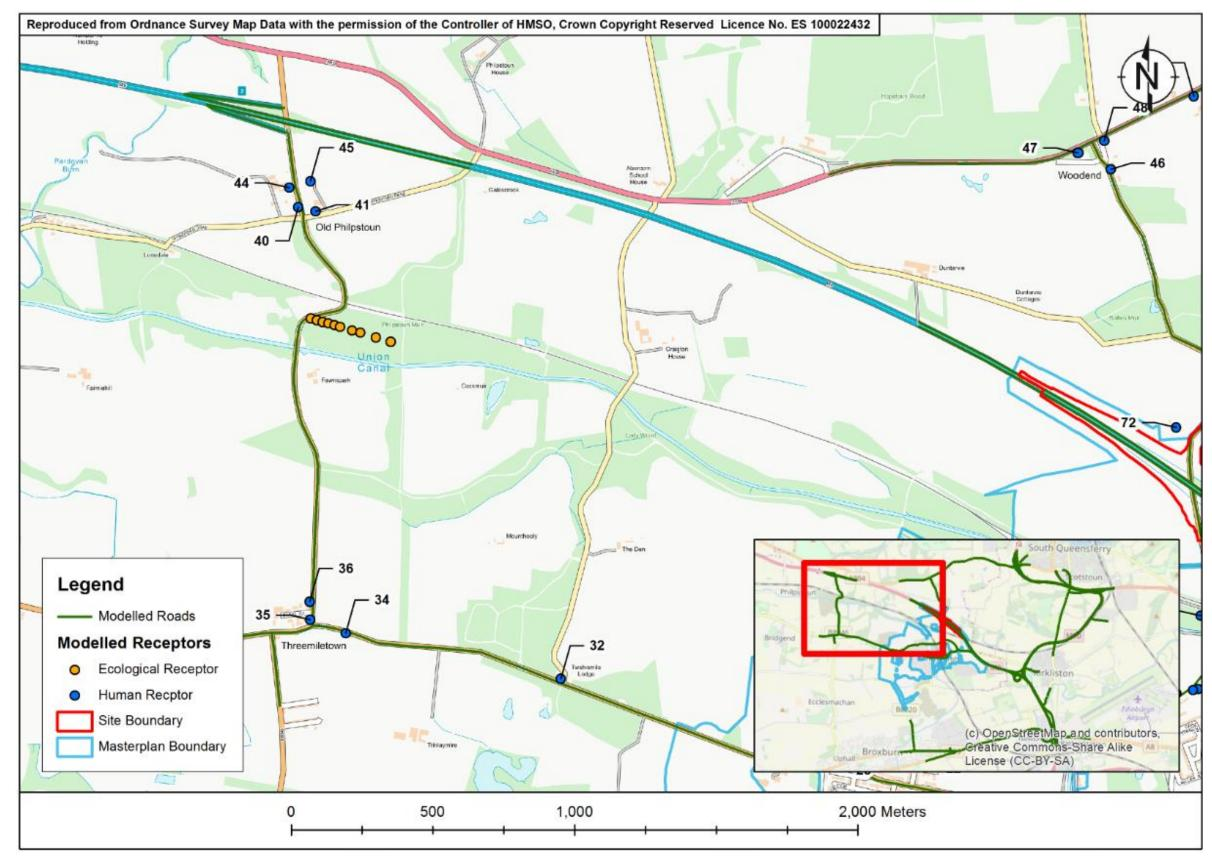


Figure 8.2a: Modelled Representative Sensitive Receptors

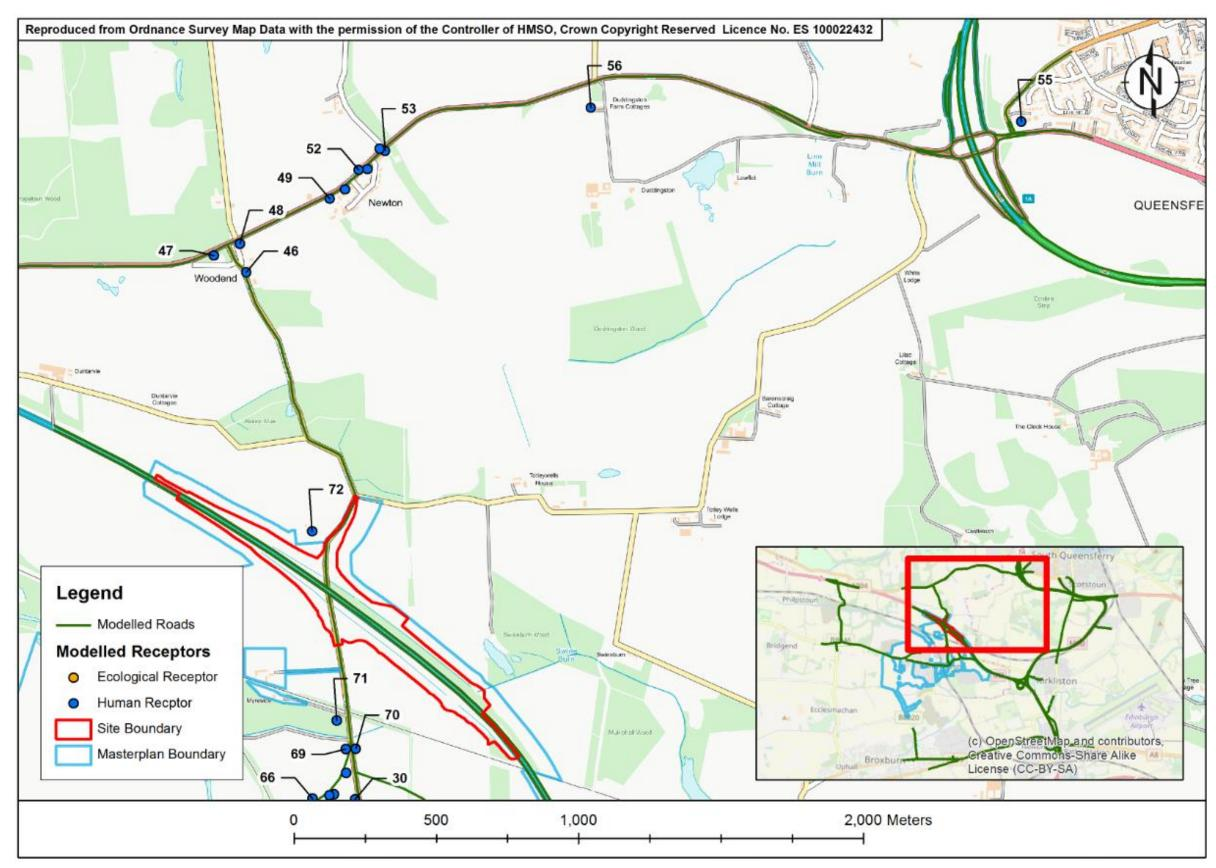


Figure 8.2b: Modelled Representative Sensitive Receptors



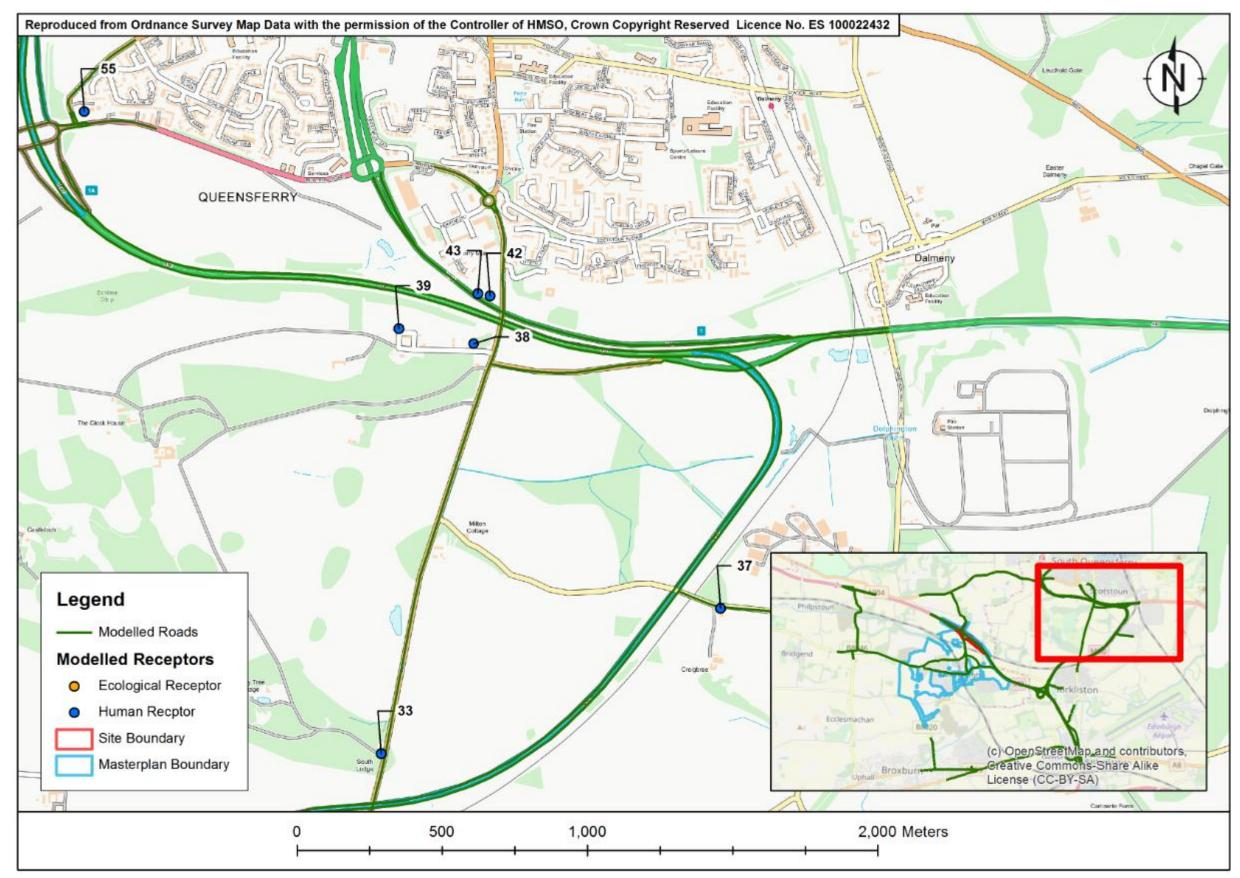


Figure 8.2c: Modelled Representative Sensitive Receptors

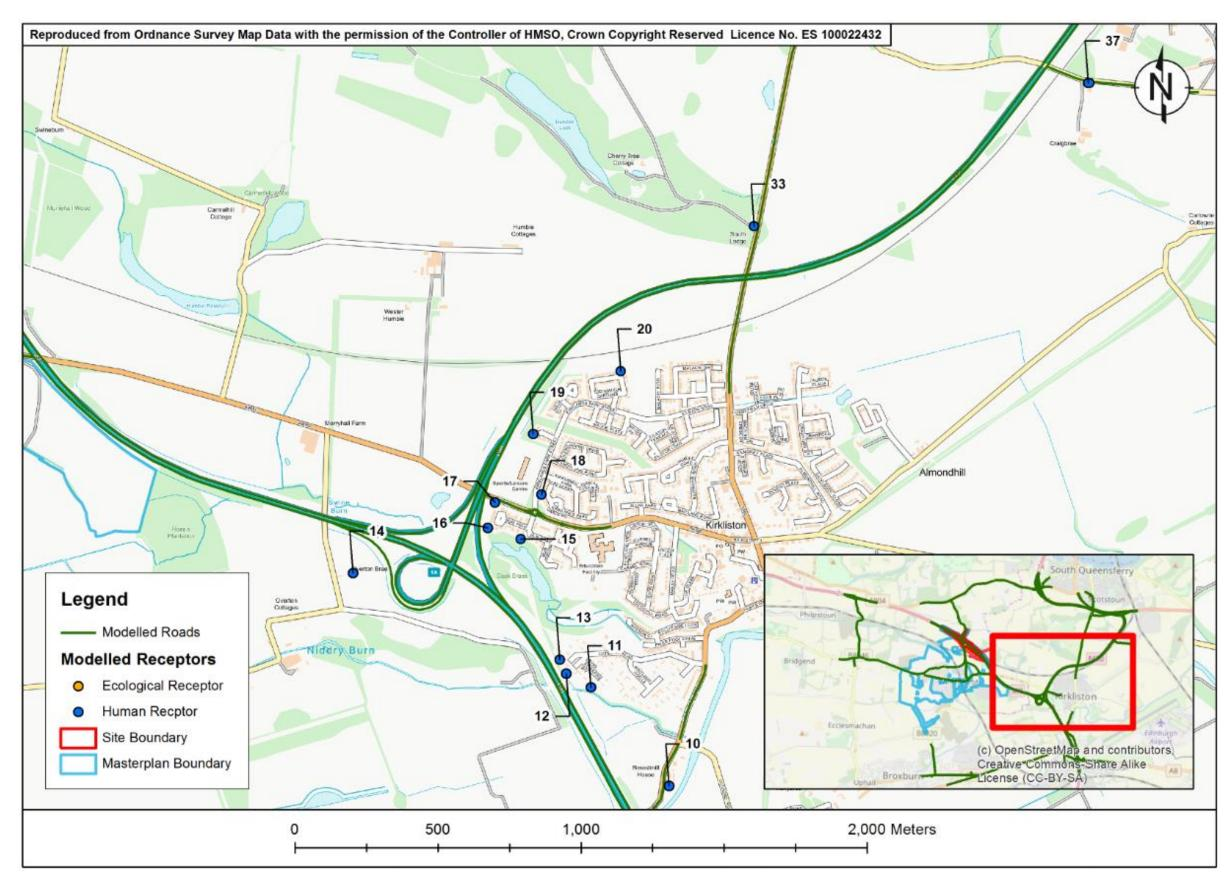


Figure 8.2d: Modelled Representative Sensitive Receptors





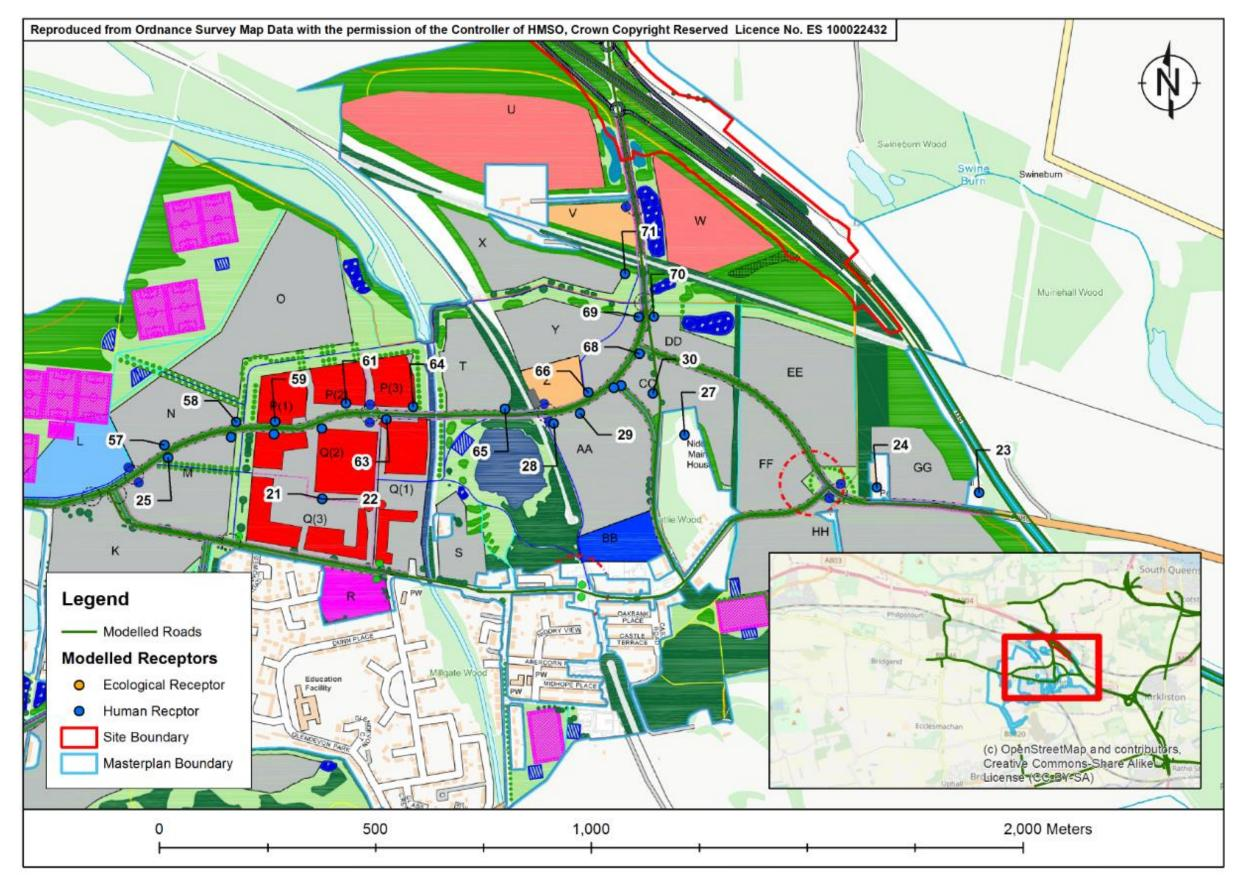


Figure 8.2e: Modelled Representative Sensitive Receptors

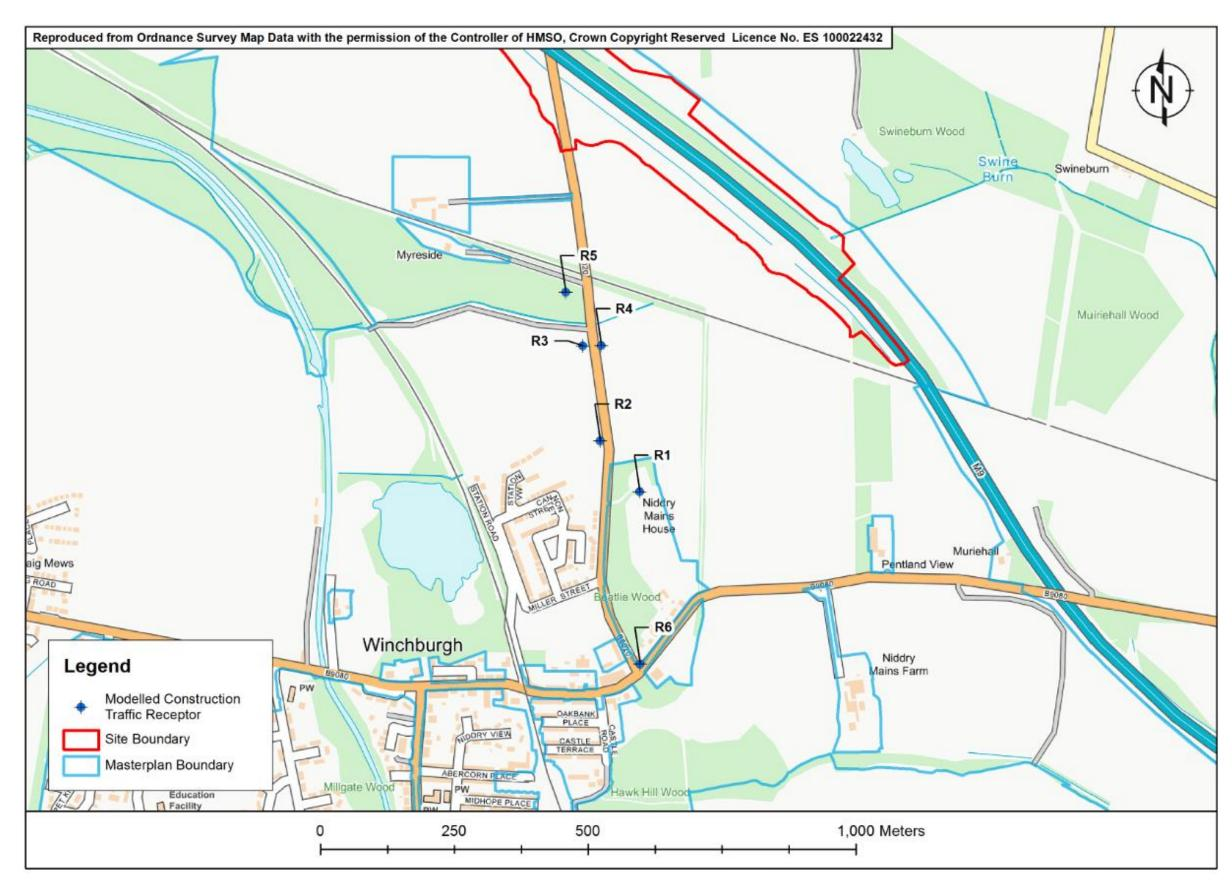


Figure 8.3: Modelled Representative Sensitive Receptors for Construction Traffic



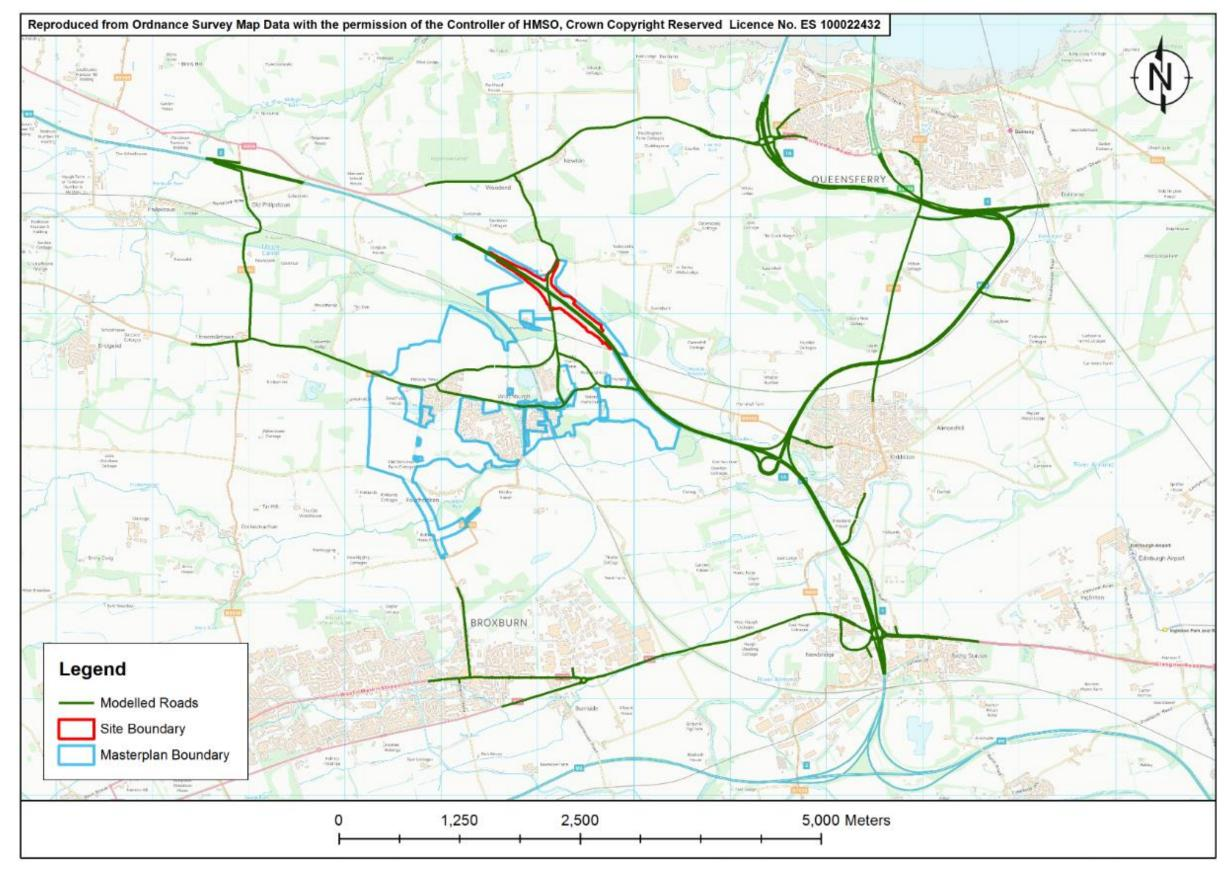


Figure 8.4: All Modelled Roads

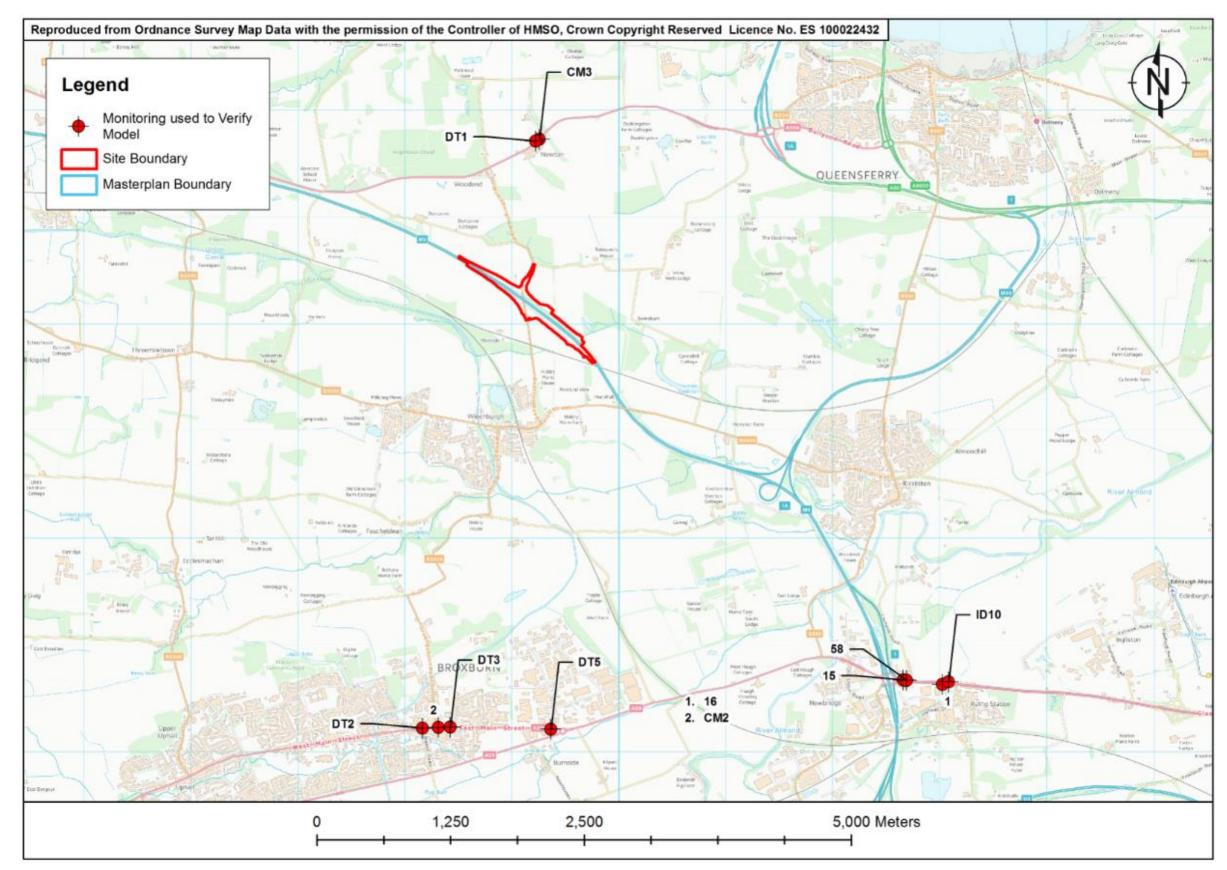


Figure 8.5: Monitoring Locations Used to Verify the Road Traffic Dispersion Model

