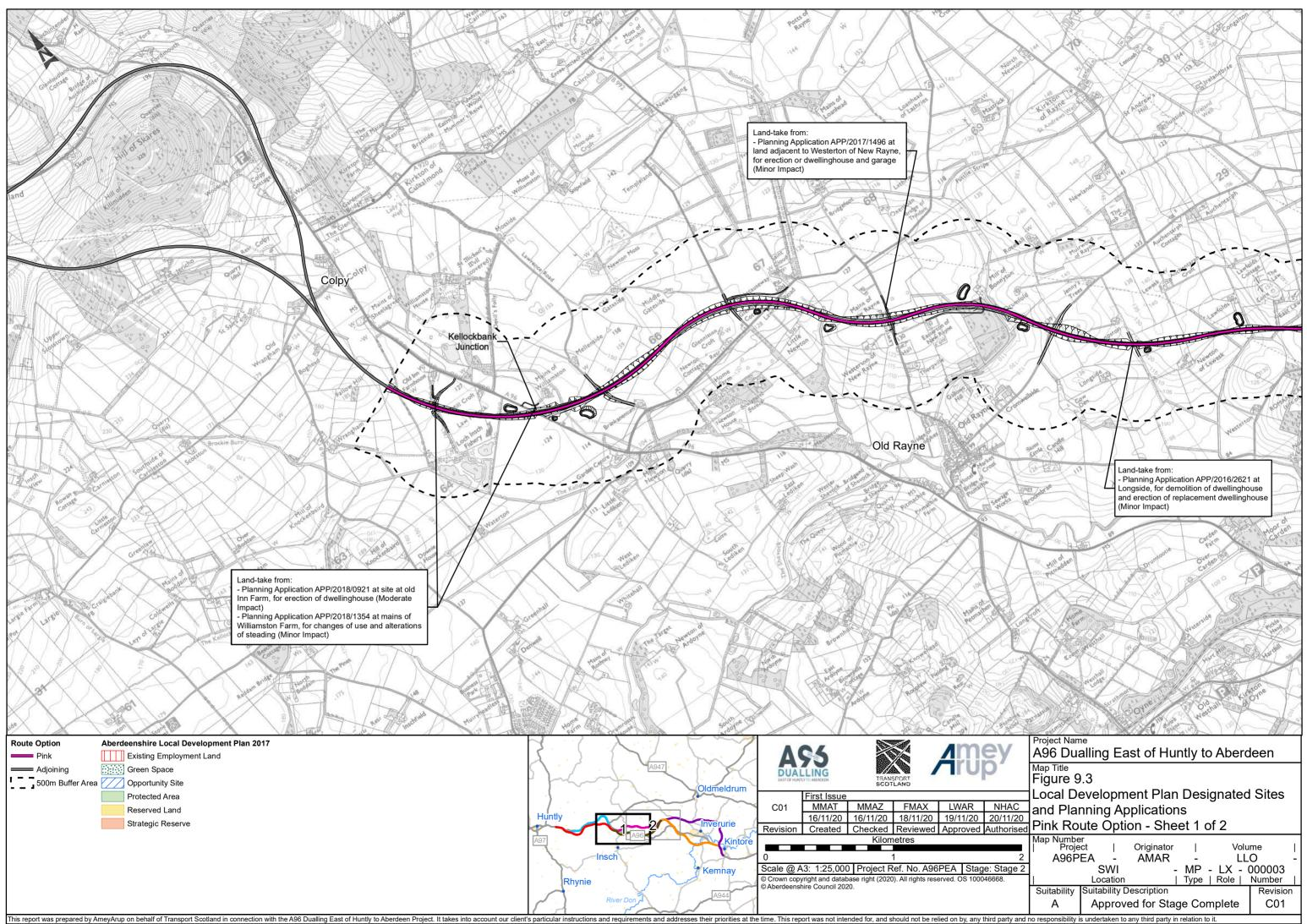
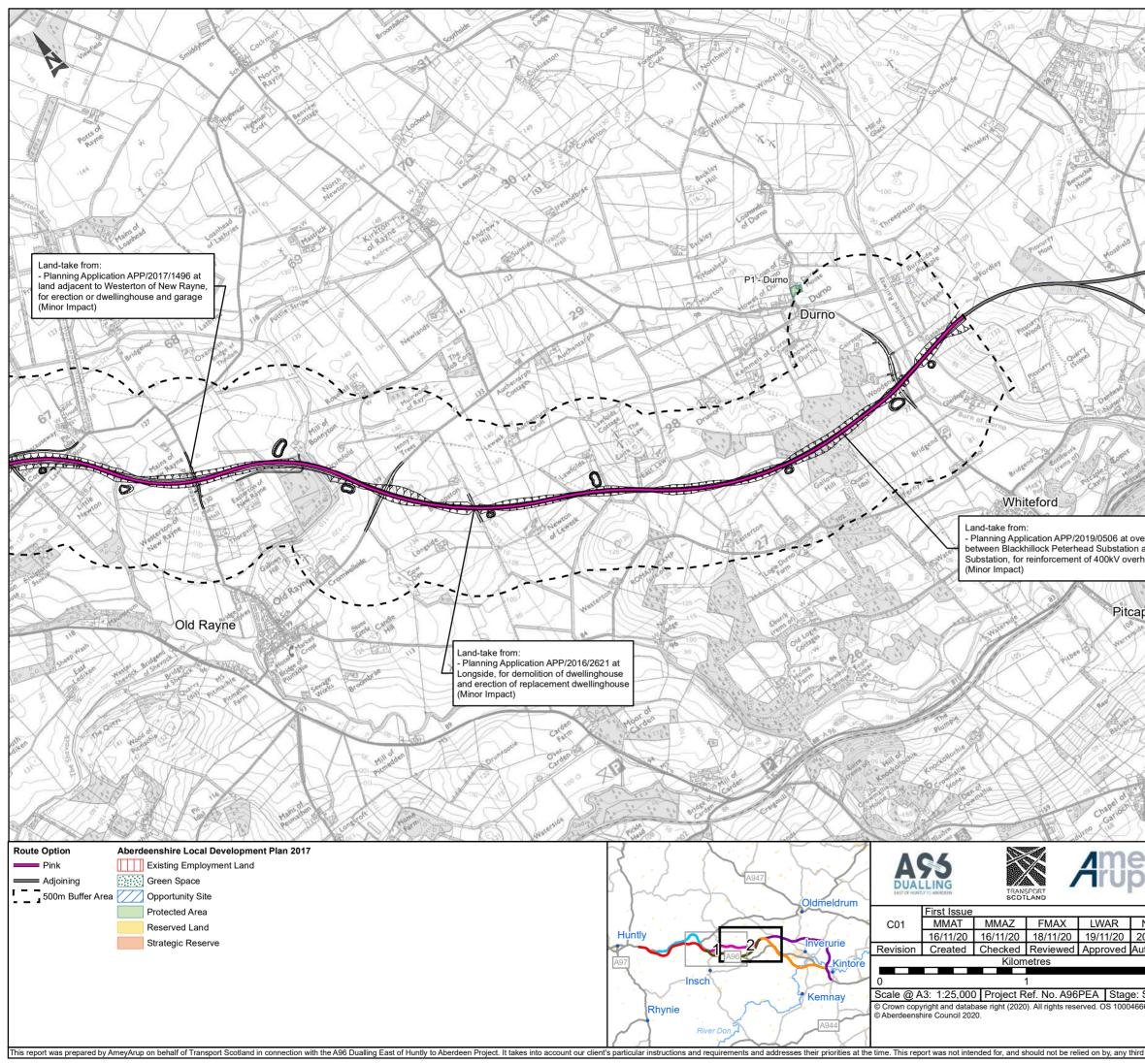
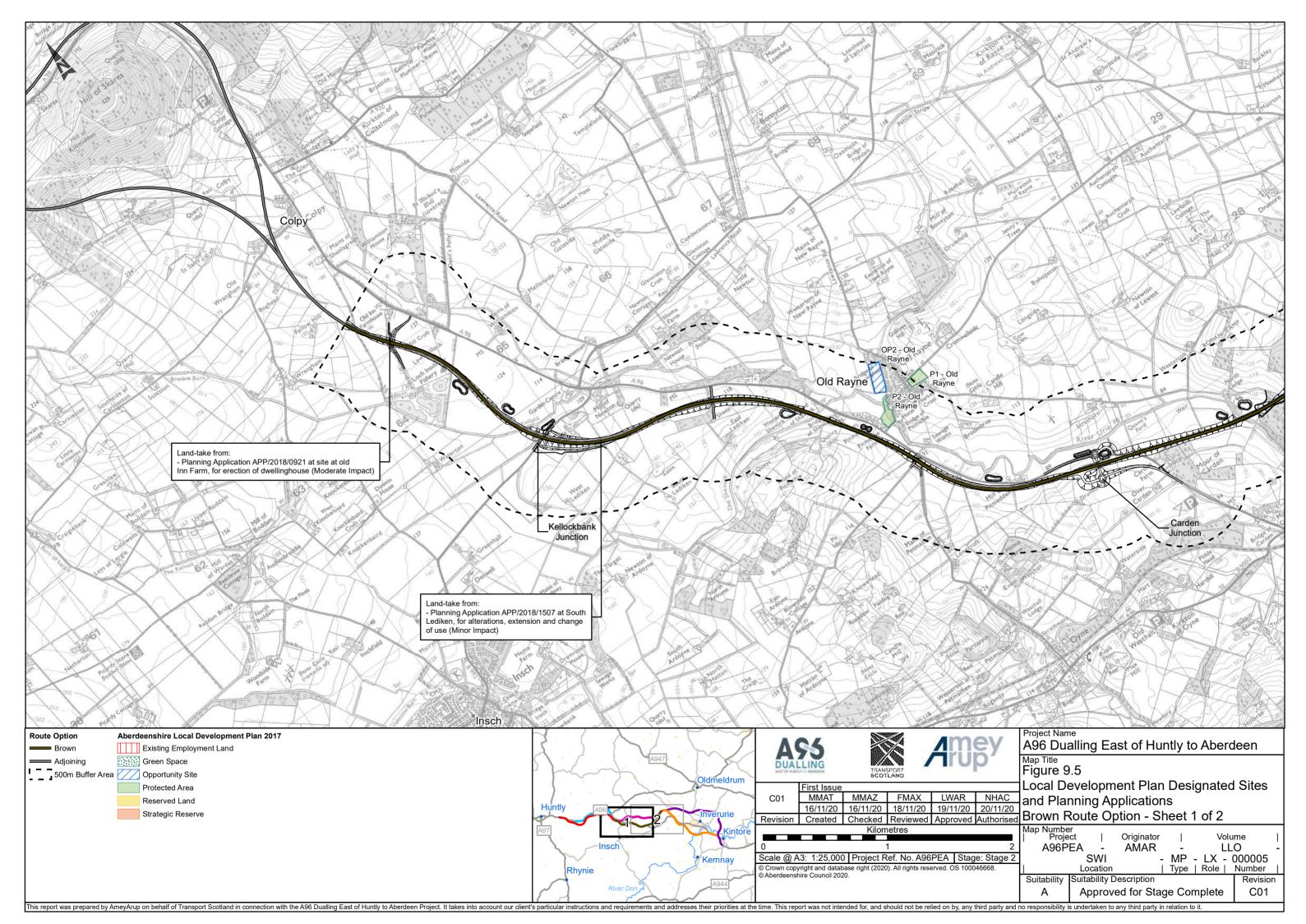


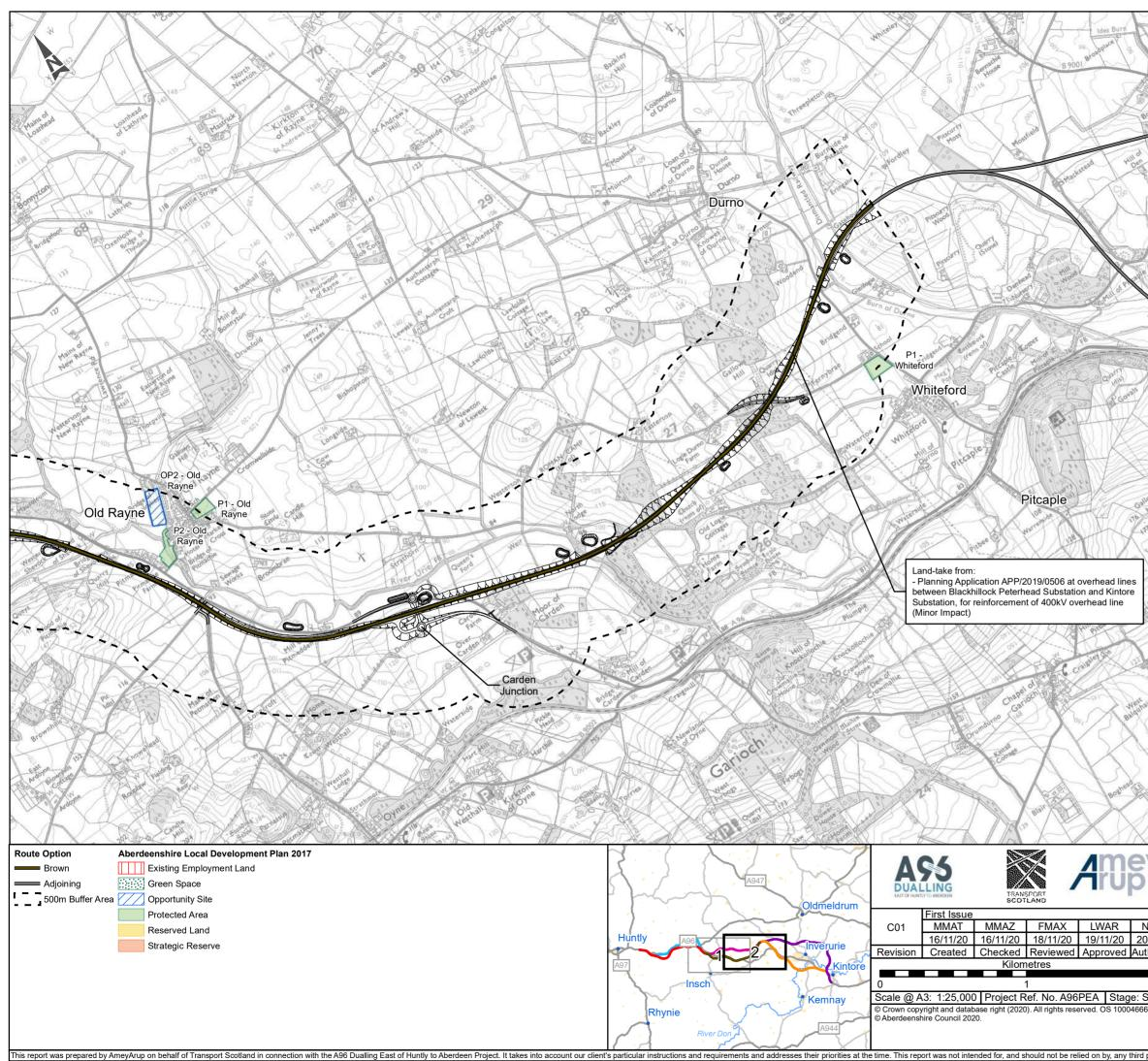
1	
LAN	
ro Hill	and the second s
10 - 12 (P)	California (1 - 1 - 1 - 1 - 1 - 1 - 1 - 1 - 1 - 1
CO CONTO	o the second
and all and and	(a) Mr. (a)
N	K K K
Calcontin	Bangroom
Can 1	
8	Lundand Contract
5	
1	
Nos side	The second second second
1.00	X Trace Is () A)
	10 manual and a second and as second and a
XX	in and the second
nipefield	to Templand
$\langle \rangle$	and a state of
A	12 And State
V/	
X16	REAL AND
XAX	west 5
7-5-9	NOT 1 PLOUTE
() BI	
	and an and a second
Kow	and a start of the
N C	and ruladin construction for the second
n >	
	SB MARCH BRAN
Mellenside	
Wells X	
Te. O	
V.	a harden to hard the hard the hard the sea
-	the second secon
	A Ser Frank
110/	and the second sec
8	1 Hong Hong I have a set of the s
1	
4, 1	Ao.
114	426 C
11A CON	A96 3 3 4 1 45 1 4 10 10
Garden Cent	196 100 Hudon Cant 100 100 100 100 100
Garden Centre	All and All All All All All All All All All Al
Garden Cont	
Carolin Cont	
Garman Carr	
Garan Carr	
Garan Contra	
Gardine Control	
Garancent	
Come Come	
Contraction of the second seco	
Contraction of the second seco	
Come Come	
Contraction of the second seco	
Contraction of the second seco	Project Name
Contraction of the second seco	Project Name
Contraction of the second seco	Project Name A96 Dualling East of Huntly to Aberdeen
Contraction of the second seco	Project Name A96 Dualling East of Huntly to Aberdeen Map Title
Contraction of the second seco	Project Name A96 Dualling East of Huntly to Aberdeen Map Title Figure 9.2
Come Come Come Come Come Come Come Come	Project Name A96 Dualling East of Huntly to Aberdeen Map Title Figure 9.2 Local Development Plan Designated Sites
Contraction of the second seco	Project Name A96 Dualling East of Huntly to Aberdeen Map Title Figure 9.2 Local Development Plan Designated Sites
Contraction of the second seco	Project Name A96 Dualling East of Huntly to Aberdeen Map Title Figure 9.2 Local Development Plan Designated Sites and Planning Applications
Contraction of the second seco	Project Name A96 Dualling East of Huntly to Aberdeen Map Title Figure 9.2 Local Development Plan Designated Sites and Planning Applications Red Route Option - Sheet 2 of 2
Contraction of the second seco	Project Name A96 Dualling East of Huntly to Aberdeen Map Title Figure 9.2 Local Development Plan Designated Sites and Planning Applications Red Route Option - Sheet 2 of 2
Contraction of the second seco	Project Name A96 Dualling East of Huntly to Aberdeen Map Title Figure 9.2 Local Development Plan Designated Sites and Planning Applications Red Route Option - Sheet 2 of 2
Contraction of the second seco	Project Name A96 Dualling East of Huntly to Aberdeen Map Title Figure 9.2 Local Development Plan Designated Sites and Planning Applications Red Route Option - Sheet 2 of 2 Map Number Project Originator Volume A96 PEA - AMAR - LLO -
Contraction of the second seco	Project Name A96 Dualling East of Huntly to Aberdeen Map Title Figure 9.2 Local Development Plan Designated Sites and Planning Applications Red Route Option - Sheet 2 of 2 Map Number Project Originator Volume A96PEA - AMAR - LLO - SWI - MP - LX - 000002
Contraction of the second seco	Project Name A96 Dualling East of Huntly to Aberdeen Map Title Figure 9.2 Local Development Plan Designated Sites and Planning Applications Red Route Option - Sheet 2 of 2 Map Number Project Originator Volume A96PEA - AMAR - LLO - SWI - MP - LX - 000002
Contraction of the second seco	Project Name A96 Dualling East of Huntly to Aberdeen Map Title Figure 9.2 Local Development Plan Designated Sites and Planning Applications Red Route Option - Sheet 2 of 2 Map Number Project Originator Volume A96PEA - AMAR - LLO - SWI - MP - LX - 000002 Location Type Role Number Suitability Suitability Description Revision
Contraction of the second seco	Project Name A96 Dualling East of Huntly to Aberdeen Map Title Figure 9.2 Local Development Plan Designated Sites and Planning Applications Red Route Option - Sheet 2 of 2 Map Number Project Originator Volume A96PEA - AMAR - LLO - SWI - MP - LX - 000002



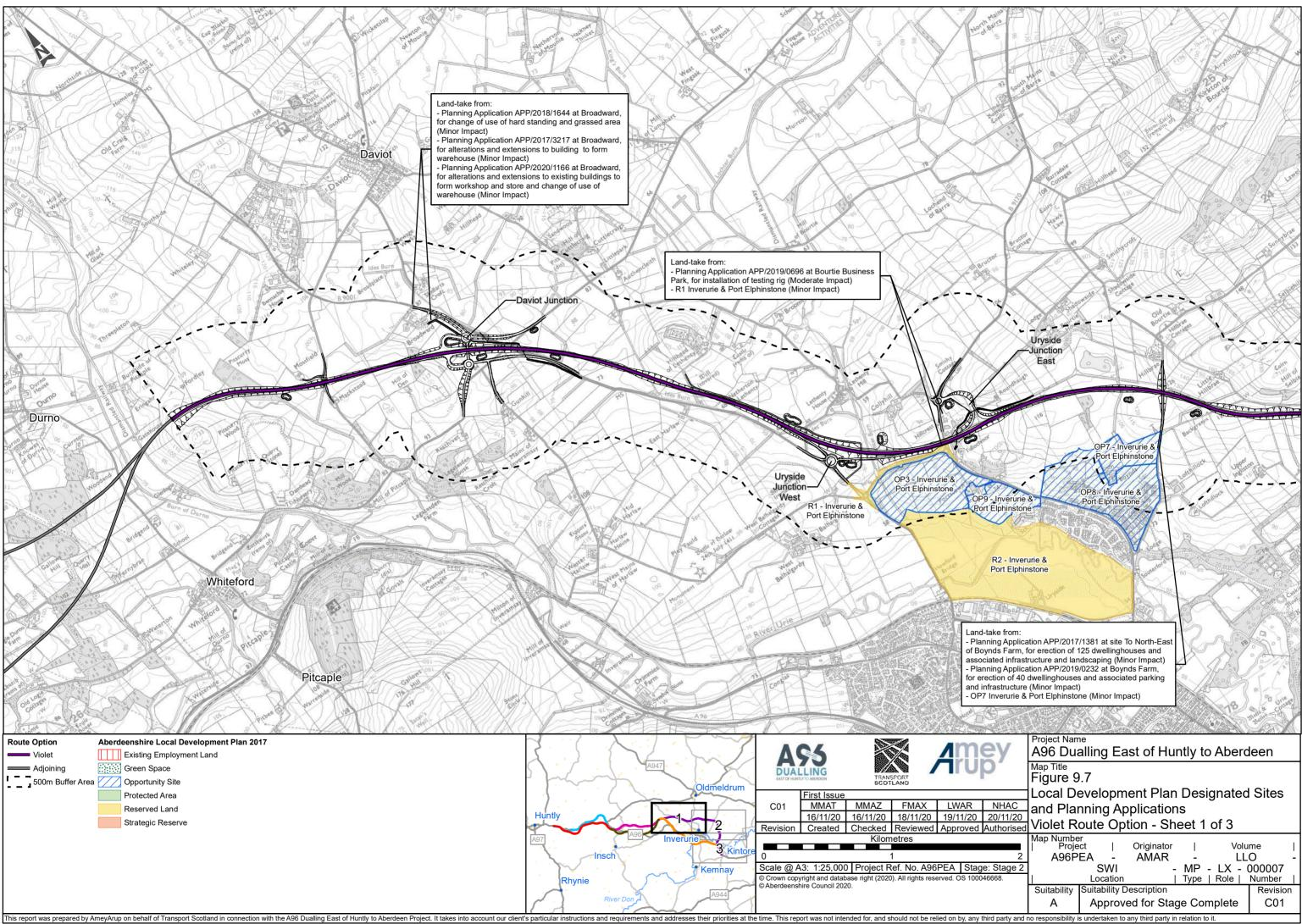


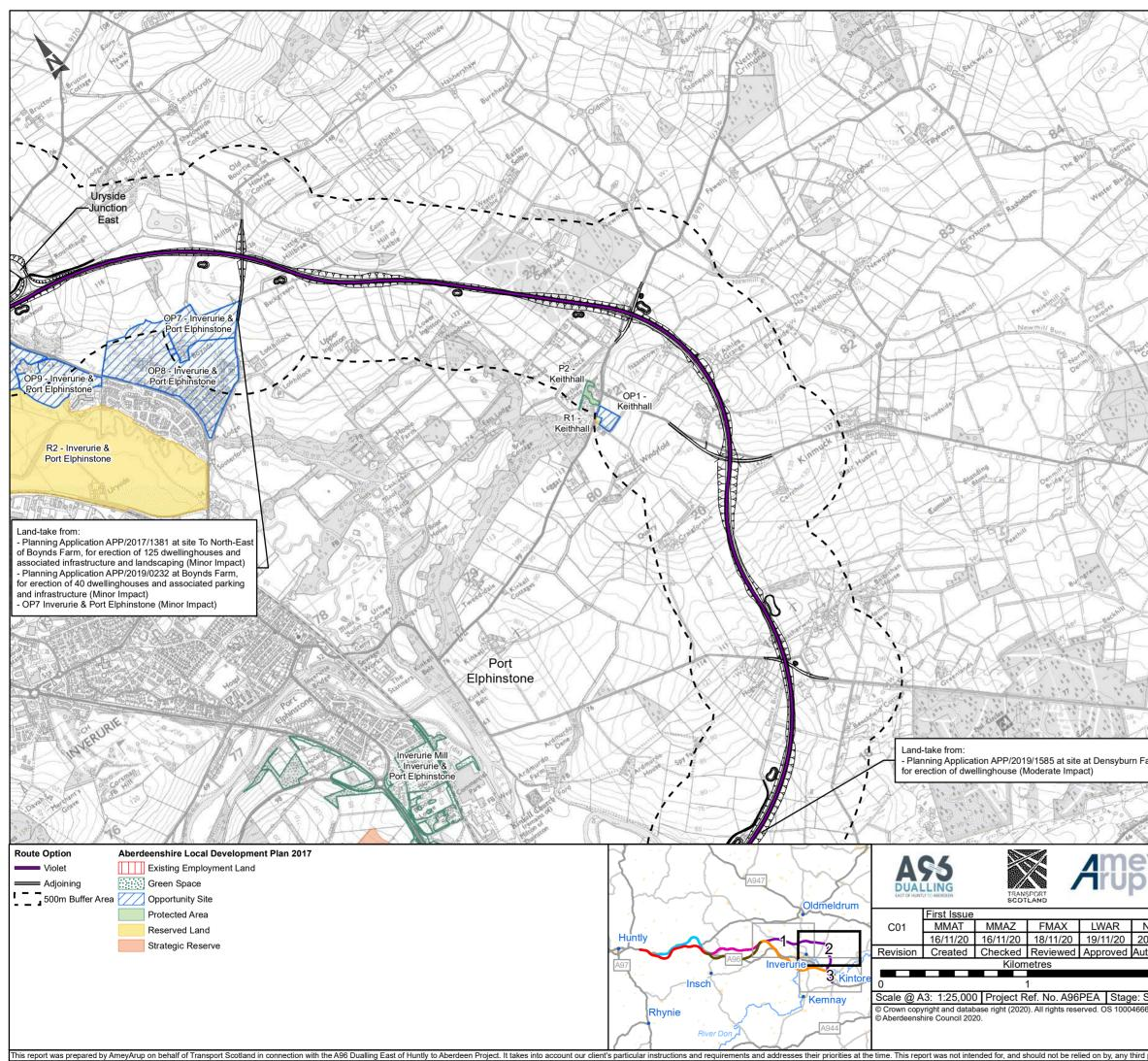
//0814_2	lovuot		
1 and a	Daviot	A NAL A	
1 del			K ())))
Daviot			N// AX/
		14 yudasmood	Sumption Company of a
SA A	5 1 11/	Meas Service	Min Kall Charles
	11110		Sandrood uniterality
1 del	semale -	1 1 2 1 1 1 1 - VI	Sandarood
1-	- Semage	SIB/1 42	Carles Conterroll
			Car Bay share
R P	Ides Burn		Par lient
a. 96	[inlace]	WEELL R	HAuch HAuch
8	0300 S	All status	1 10
90 56 B 9001	And	Stort The Contraction	NAND
114	l B		
1 1			XX / Sp
	1 des	Start A	
	6		
- V			
10	1		
amachistea	d Hillion	The Polles	2 C
D Macksu	- Jere	Guna Suna	Le s PS
S.	1991	Gau	
112			XXXV
V	\square		XXXX
1		92 65 92 33	
20		tenning and the manner	
0,00 00/		THE PRINESS MINT ME	Stat 1
6 HIM	Xale	Restriction	
Mood Color	mulore	Reschut	0000000
57 C.1	Multo	alen The Market	Der 6 100
	8	et the Sol	Ser and the series
No and			512 / X is BUN T
118		NA VOA	S S Sugar
C 16			Sugar Haute
e surre	100400000	N dittan	NEDA L CEDA
25 A C. X	Quarter	Sal tran Si	Whatter way Ham
2000	Carab /	Manual 12217 S. Manual Office Control of Con	Warden and Antonio
	Govals	001-001-001-001-001-001-001-001-001-001	
			Transition I
	AHX	X X VICE SALLY	The X
erhead line		Loo Muleer and	
erhead line and Kintor nead line		Contraction of the second	A start
and Kintor		Contraction of the second	A start
and Kintor			A start
and Kintor nead line	e		A start
and Kintor	e		A start
and Kintor nead line			A start
and Kintor nead line	e		A start
and Kintor nead line	e		A start
and Kintor nead line	e		A start
and Kintor nead line	e		A start
and Kintor nead line			A start
and Kintor nead line			A start
and Kintor nead line			
and Kintor nead line			
and Kintor nead line			
and Kintor nead line	e Configure The Configure The Configure The Configure Configure The Configure The Configure Conf		
and Kintor nead line	e Configure The Configure The Configure The Configure Configure The Configure The Configure Conf		
and Kintor nead line	e Configure The Configure The Configure The Configure Configure The Configure The Configure Conf		
and Kintor nead line	e Configure The Configure The Configure The Configure Configure The Configure The Configure Conf		
and Kintor nead line	e Configure The Configure The Configure The Configure Configure The Configure The Configure Conf		A Constant of the second of th
and Kintor nead line	e Configure The Configure The Configure The Configure Configure The Configure The Configure Conf		A Constant of the second of th
and Kintor nead line	e ogen ogen ogen ogen ogen ogen ogen oge		
and Kintor nead line	re or of the or of the or of the or of the o		A Contraction of the second se
and Kintor nead line	e Gange Barde Project Narr A96 Dua		A Contraction of the second se
and Kintor nead line	re Control Project Narr A96 Dua Map Title	e alling East of Huntly t	A Contraction of the second se
and Kintor nead line	Project Nam A96 Dua Map Title Figure 9	endling East of Huntly t	o Aberdeen
and Kintor nead line	Project Nam A96 Dua Map Title Figure 9	e alling East of Huntly t	o Aberdeen
and Kintor read line	Project Nam A96 Dua Figure 9 Local De	endling East of Huntly t	o Aberdeen
and Kintor read line	Project Nam A96 Dua Map Title Figure 9 Local De and Plan	e alling East of Huntly t A evelopment Plan Des aning Applications	o Aberdeen
and Kintor read line	Project Nam A96 Dua Map Title Figure 9 Local De and Plan Pink Ro	enting Applications ute Option - Sheet 2	o Aberdeen
and Kintor read line	Project Nam A96 Dua Map Title Figure 9 Local De and Plan Pink Ro Map Numbe	e alling East of Huntly t A evelopment Plan Des ning Applications ute Option - Sheet 2	o Aberdeen ignated Sites of 2
and Kintor read line	Project Nam A96 Dua Map Title Figure 9 Local De and Plan Pink Ro Map Numbe Project	e alling East of Huntly t A evelopment Plan Des ning Applications ute Option - Sheet 2 ft	o Aberdeen ignated Sites of 2
and Kintonead line	Project Nam A96 Dua Map Title Figure 9 Local De and Plan Pink Ro Map Numbe	e alling East of Huntly t A evelopment Plan Des ning Applications ute Option - Sheet 2 ft Originator EA - AMAR -	o Aberdeen
and Kintonead line	Project Nam A96 Dua Map Title Figure 9 Local De and Plan Pink Ro Map Numbe Project	e alling East of Huntly t A evelopment Plan Des ning Applications ute Option - Sheet 2	o Aberdeen ignated Sites of 2 Volume
and Kintor read line	Project Nam A96 Dua Map Title Figure 9 Local De and Plan Pink Roo Map Numbe A96P	e alling East of Huntly t A evelopment Plan Des ning Applications ute Option - Sheet 2	o Aberdeen ignated Sites of 2 Volume
and Kintor read line	Project Nam A96 Dua Map Title Figure 9 Local De and Plan Pink Roo Map Numbe A96P	e alling East of Huntly t A evelopment Plan Des ning Applications ute Option - Sheet 2 ft	o Aberdeen ignated Sites of 2 Volume LLO - - LX - 000004 Role Number





2		Ant	200	Hitter	eich	all all a
	1 17	Th'	600	Lucier Auchene	1	AN /
Stellard	The .	bb	1 33	C Han	1	KIN
	1012	193/20	~~~	NY XI		fairle
101	A.S.L	$h \leq$		>		
		\sim	(° She	X	
Broadward		SZI	N P	1200	//Xet	Esta A
Bro			3	P	-	105 Starter 29
14					K)	Hunerer 2
1200	No N	XV			10	of the Dalle
K. X	$D \Delta I h$	1-2X	XT	10		a Theil
8 122	AB2	Gunhill	X / /	RAS		Ides Burn Mar
103h	001	Keu			Jan Starten Starte	
(1)		AR .		X / Γ		
I. K	AN		XX	XL	-	larian to
93	hive IV		VZ	VII	East	XX
La Xe	1 10 (12)	three ansat		ZM	\sim	χ
LA HA	Lesalesden La	Nº.	and a		X	$\setminus Z$
el la	Lepinden Lan	YN	A.	XX	1	1211
1 Sto	Resthing	2)/(4	20 00 108		Y	\searrow $^{\circ}$
lesden	AN.	Ital	XX.	Midaw	/ ,	K (L-
1082		1 Cont	Card X	thid w	A	- YSPE
			100 Stans	- ARA TES	52	
					1	Cauld of
and the second second	1-90-	XX		Ed /	1	Plet fauld plate of
Inverties	1 1999		Avaster"	Hanst Hans	-	to 1
Keraces?	1 CT 10 91		11.6/	N West Harlan	0	- 27
Inveranso		ALER		1 to Be	100	Monument
	100	1 of all com	THE		S	Monut Silo
Y's	XoX	are fint			X.	1º A
	" X 1	210	1/19 1/19/1	MIN (N	XX	tot
	Z	CIN.		X		1-1
Laur		Sold and	4. Mer			+
-190-	1000	North Carl		Inversion		State of Long Street of Long Street
10045 091	SUX	JH2151		Chr. Del	mmles Farm	
HUL	NSSX)			N 80	Farm	A Stone
A M	XÐN	Stone .	AS.	X	Stat	N D
165/2	XXII.	XIIX	A	9L 08 Destructes a		A 96
Sarahis	BRAC	KA () \		08 Denmarkes	A	Contraction of the second
	RINK	6N L (X	Ŧ	
200	TXTX		5001		20	
Newton	IX N	BZ V	1 ATT ALL	Constant of the second	2F-	HX T
Balqu		ain Stants	AT SOL	TA	45	AK
SXX C	Balqui	ins an in	Wetherton Oct	far/	28	2515
IXX	XX		AN	Coste of on Netherton	<	NV20
S	23			the last	p.	1100
	1		2 (<i>5</i> /)	\sim /	X	N/N
(more)	111	X	Br St			143
(AN	4-2 V	X	AX (- Cond	S	11162
tain all the	C m	SX.	10/100	Nethercon of		NOX
2 (~		Nº-X	- Jost f	Pa Bard	-	Priddheon Pr
1-	tr	XX	011-	1 / Sec. 34	X	Wigh X
th.	1)	Blairbowie and	-0g1	Burnsderot		(XO)
K	S IN	Blan	100, 153	Bala		EX
A	AN-	XP	El ind	APHIN	P	Frank Co
$\langle \rangle$	C/X	EX X	11 11 AP	XIIIX	SP	they a
X	XXXX	the ter Hut	owie to	MAD	MIL	actingters and
X	Martin 1	EL BISIT	X: m	1000 Jope	on	130 unglews
	Toxy	A	1. 1. 1. 1. 1. 1. 1. 1. 1. 1. 1. 1. 1. 1	- Made	a.+	nood Ar a
N 1111883	Project Nam	Ie		NT / MT	1.1.1	
V			st of Hu	ntly to Ab	erd	leen l
	Map Title			,,		
0	Figure 9	6				
	-		ont Dian	Doolana	to d	Siton
				Designa	ueo	Siles
NHAC 0/11/20	and Plai	nning Ap	plication	IS		
uthorised	Brown F	Route Or	otion - Sł	neet 2 of	2	
	Map Numbe	r				
	Proje	ct	Originator		Volu	
2	A96P		AMAR	-	, LL	
Stage 2	1	SWI Location	-	MP - LX Type Rol	∖ - (□ '	000006
	l Suitability	Suitability D	escription	iype Kol	ت	Revision
	A			ne Comple	te	C01
		white	SU IOI SIA	ge Comple	ι C	001
I north ord	no reconcibility :	a undertelien te	any third parts in	relation to it		





JAN I	
4	
1 1	AND NOT CONTRACTOR DEST
XIA	Ca MARKAN A CONTRACTOR AND
16 1	
1/2/	
Yh	CINERAL AND A CARLANDA
630	
P	
~1 /	Vo V V V V V V V V V V V V V V V V V V
-1.2	98 / 1 1 2 X (Y - V X 38 / 1 1 1 1 1 1 1 1 1 1 1 1 1 1 1 1 1 1
100 1	
(SA	ANA WARDER AND ANA ANA ANA ANA ANA ANA ANA ANA ANA
1107	
11/2	
XIV	All a comment
al st	and the second s
162	water and the second se
2 and	to the second se
X	The state of the s
X	
153	A A A A A A A A A A A A A A A A A A A
- HAU	and the second s
- AM NO	and a start a star
1059	
511	Broads Ar Ar
VC	A A A A A A A A A A A A A A A A A A A
100	
You want	
N	Charles A A Contraction of the
AV	
	(suse 1000 strain () () () () () () () () () (
EL EL	NAME VO XXX VICANA AND AND AND AND AND AND AND AND AND
NH	A Contraction of the second states and the s
1 808	De a a a a a a a a a a a a a a a a a a a
cotage (A TO
1	
8/8	
45 1	total total and the second sec
1 + 1 +	and could fail and the second se
4. 4 . 12	post of the second s
A 1. 4 1.1	
1. Jackston T	TATE AND ARE SERVICED TO TAKE SEA AND A ATTEMPT
1 1 44 10	
£ 1 1 1/ 1	
C 1 1 21	
1 Y D	
1 1251	and the second
91/23	Contra to total and the
1	Tot a profile to the prost of the total
B	comments and the second of the
1 Mar	
K -	
127	
JX	10 1 1 1 1 1 1 1 1 1 1 1 1 1 1 1 1 1 1
1 1 2	the state of the s
MAX	Sold Market A Sold Bar Sold Sold Sold Sold Sold Sold Sold Sold
X	and an and a second and a second and a second a
Æ	and a second and a second and a second
×5	the determined of the second o
	The second secon
×.	and the second s
	And standard and a standard and a standard a stand
X	Author And
New	
New Weight	hill Burn
News	
News	
News	
Newa	
News and the second	
A CONTRACTOR OF	nill Burn
No of the second s	hill Burn
New York	hill Burn
New Weiner	till Burn
	nil Burn
	till Burn
New Party Contraction of the second s	till Burn
	nil Burn
A CONTRACTOR	nil Burn ununun ununun unununun
A CONTRACTOR	hill Burn ununun ununun unununun
A CONTRACTOR	nil Burn
A CONTRACTOR	hill Burn ununun ununun unununun
A CONTRACTOR	hill Burn ununun ununun unununun
Farm	hill Burn ununun ununun unununun
A CONTRACTOR	till Burri under and
A CONTRACTOR	Project Name
A CONTRACTOR	Project Name
A CONTRACTOR	Project Name A96 Dualling East of Huntly to Aberdeen
A CONTRACTOR OF THE OWNER OWNER OF THE OWNER OWNE	Project Name A96 Dualling East of Huntly to Aberdeen Map Title
A CONTRACTOR OF THE OWNER OWNER OF THE OWNER OWNE	Project Name A96 Dualling East of Huntly to Aberdeen Map Title
A CONTRACTOR OF THE OWNER OWNER OF THE OWNER OWNE	Project Name A96 Dualling East of Huntly to Aberdeen Map Title Figure 9.8
A CONTRACTOR OF THE OWNER OWNER OF THE OWNER OWNE	Project Name A96 Dualling East of Huntly to Aberdeen Map Title Figure 9.8
Farm	Project Name A96 Dualling East of Huntly to Aberdeen Map Title Figure 9.8 Local Development Plan Designated Sites
Farm	Project Name A96 Dualling East of Huntly to Aberdeen Map Title Figure 9.8 Local Development Plan Designated Sites
Farm	Project Name A96 Dualling East of Huntly to Aberdeen Map Title Figure 9.8 Local Development Plan Designated Sites and Planning Applications
Farm WHAC 20/11/20	Project Name A96 Dualling East of Huntly to Aberdeen Map Title Figure 9.8 Local Development Plan Designated Sites and Planning Applications
Farm	Project Name A96 Dualling East of Huntly to Aberdeen Map Title Figure 9.8 Local Development Plan Designated Sites and Planning Applications Violet Route Option - Sheet 2 of 3
Farm WHAC 20/11/20	Project Name A96 Dualling East of Huntly to Aberdeen Map Title Figure 9.8 Local Development Plan Designated Sites and Planning Applications Violet Route Option - Sheet 2 of 3
Farm WHAC 20/11/20	Project Name A96 Dualling East of Huntly to Aberdeen Map Title Figure 9.8 Local Development Plan Designated Sites and Planning Applications Violet Route Option - Sheet 2 of 3
Farm WHAC 20/11/20	Project Name A96 Dualling East of Huntly to Aberdeen Map Title Figure 9.8 Local Development Plan Designated Sites and Planning Applications Violet Route Option - Sheet 2 of 3
Farm	Project Name A96 Dualling East of Huntly to Aberdeen Map Title Figure 9.8 Local Development Plan Designated Sites and Planning Applications Violet Route Option - Sheet 2 of 3
Farm	Project Name A96 Dualling East of Huntly to Aberdeen Map Title Figure 9.8 Local Development Plan Designated Sites and Planning Applications Violet Route Option - Sheet 2 of 3
Farm	Project Name A96 Dualling East of Huntly to Aberdeen Map Title Figure 9.8 Local Development Plan Designated Sites and Planning Applications Violet Route Option - Sheet 2 of 3 Map Number Project Originator Volume A96PEA - AMAR - LLO - SWI - MP - LX - 000008
Farm	Project Name A96 Dualling East of Huntly to Aberdeen Map Title Figure 9.8 Local Development Plan Designated Sites and Planning Applications Violet Route Option - Sheet 2 of 3 Map Number Project Originator Volume A96PEA - AMAR - LLO - SWI - MP - LX - 000008
Farm	Project Name A96 Dualling East of Huntly to Aberdeen Map Title Figure 9.8 Local Development Plan Designated Sites and Planning Applications Violet Route Option - Sheet 2 of 3 Map Number Project Originator Volume A96PEA - AMAR - LLO - SWI - MP - LX - 000008 Location Type Role Number Suitability Suitability Description Revision
Farm	Project Name A96 Dualling East of Huntly to Aberdeen Map Title Figure 9.8 Local Development Plan Designated Sites and Planning Applications Violet Route Option - Sheet 2 of 3 Map Number Project Originator Volume A96PEA - AMAR - LLO - SWI - MP - LX - 000008
Farm MHAC 20/11/20 40/11/20 40/11/20 40/11/20 50/11/20 668.	Project Name A96 Dualling East of Huntly to Aberdeen Map Title Figure 9.8 Local Development Plan Designated Sites and Planning Applications Violet Route Option - Sheet 2 of 3 Map Number Project Originator Volume A96PEA - AMAR - LLO - SWI - MP - LX - 000008 Location Type Role Number Suitability Suitability Description Revision

