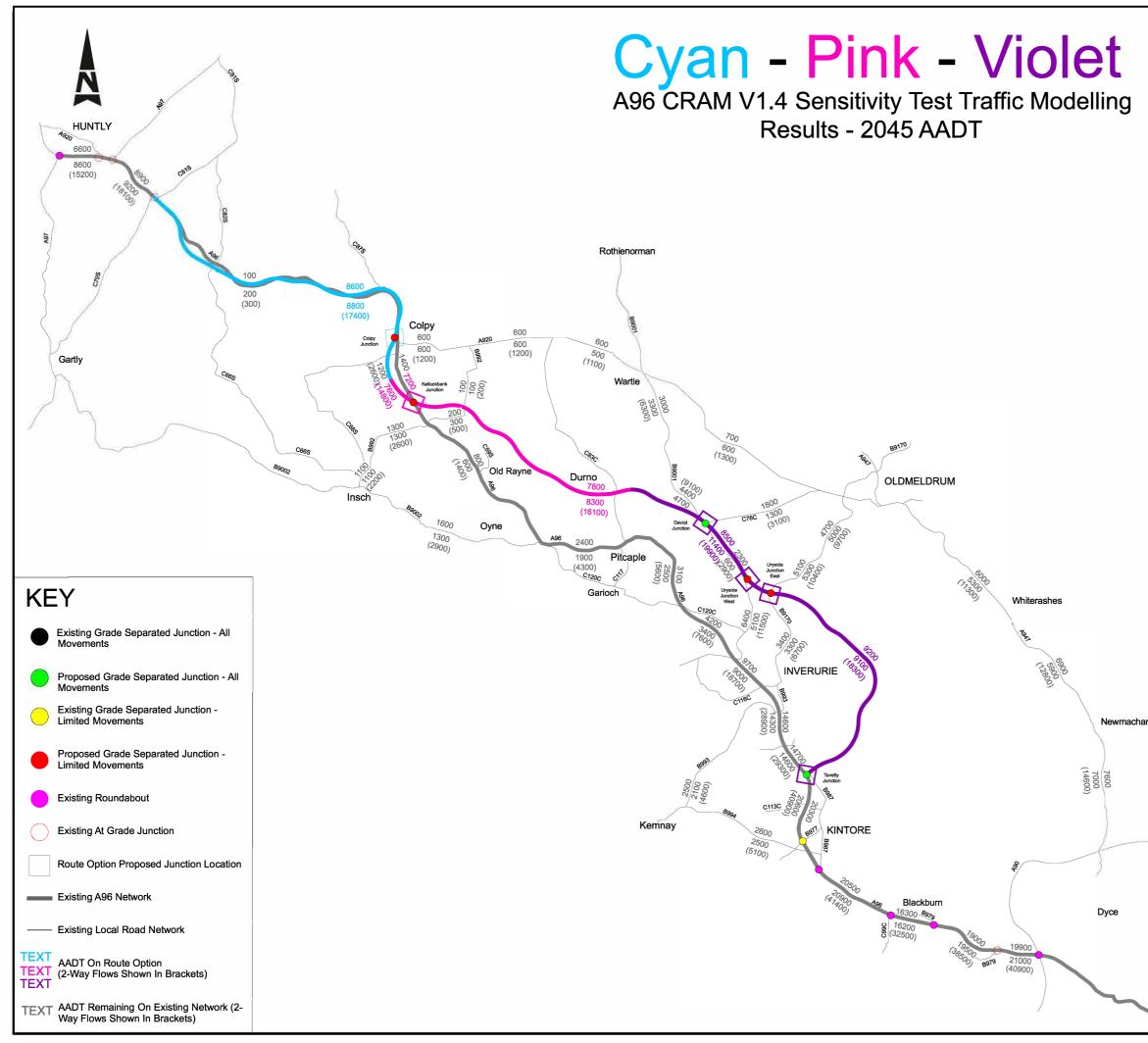
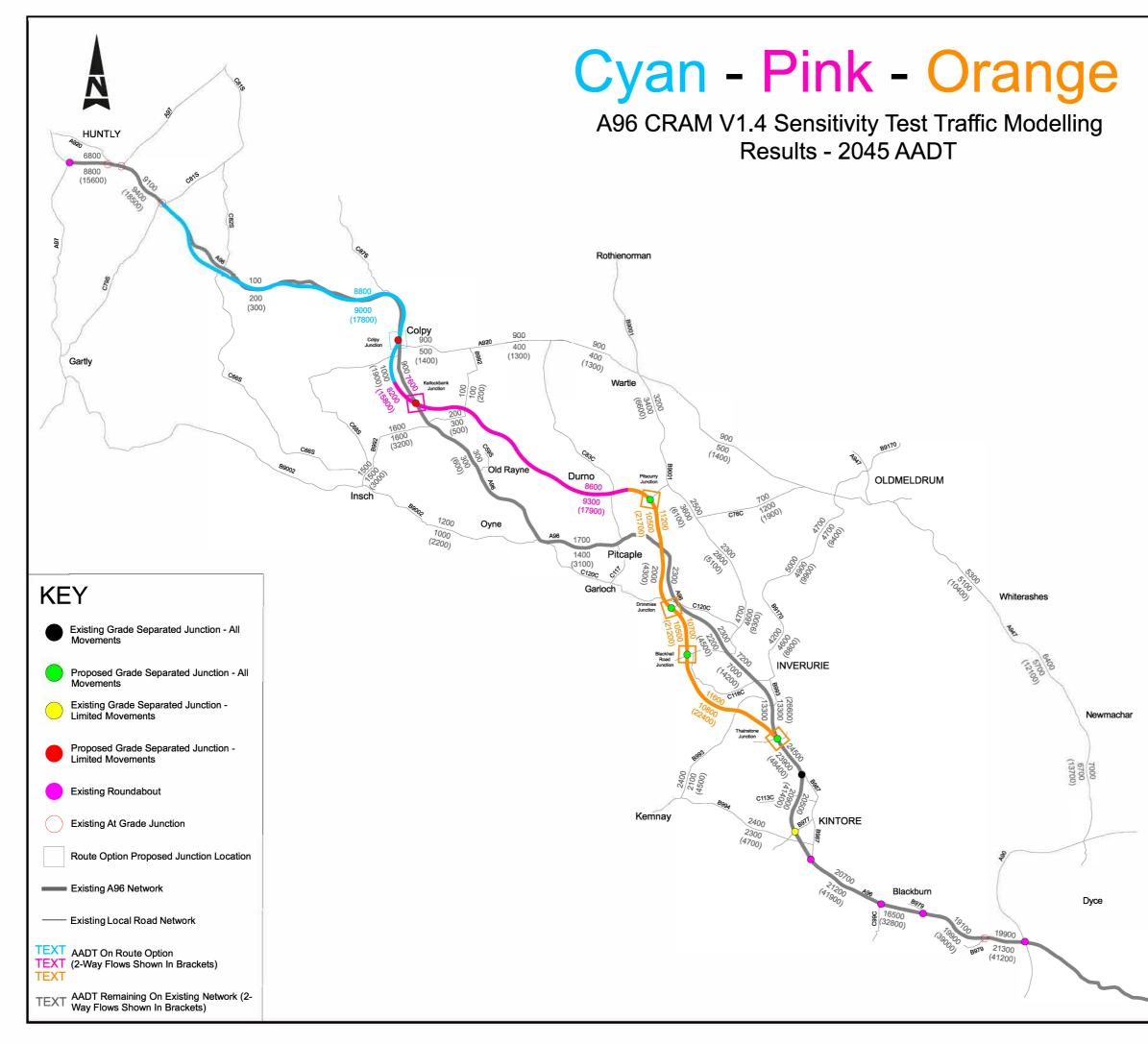


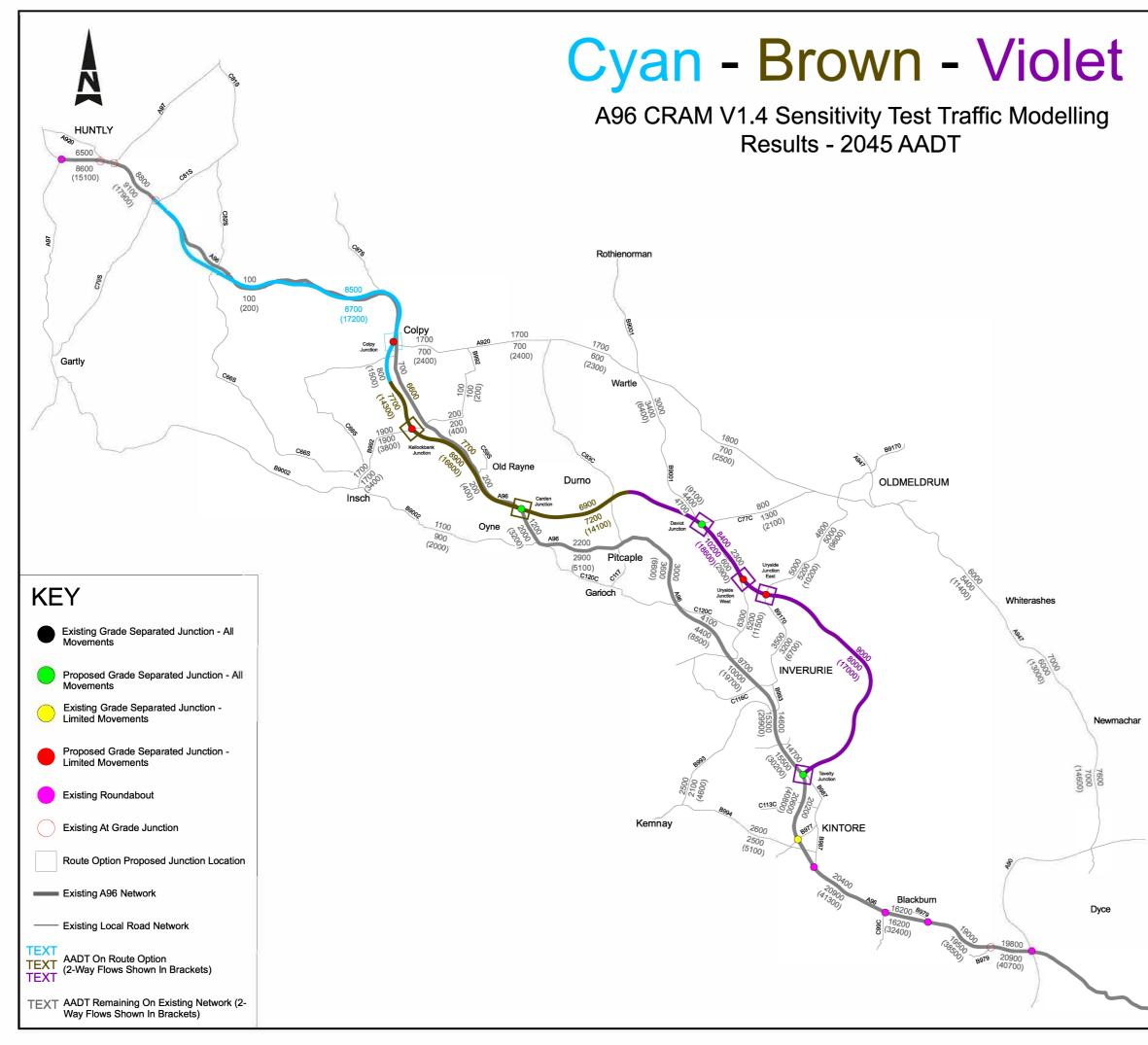
NOTES 1. Traffic flows shown are 24-hour AADTs (vehicles per or (vpd)) factored from the Early AM, AM, PM and Interpe- one hour model outputs (2045 CRAM Economic model V1. 2. The Existing Junctions shown are where the existing A forms a junction with existing A, B and C class roads and fu- unclassified roads at Thainstone Roundabout.	ak 4). 96
	GMAC
	7/12/20 horised
Scale @ A3: NTS Project Ref. No: 250002-92 Stage: ST © Crown copyright and database right (2020). All rights reserved. OS 10004666i Stage: ST © Aberdeenshire Council (2020). Contains public sector information licensed under the Open Government Licence	3.
EAST OF HUNTY TO ASERDEN	
Project Name A96 Dualling East of Huntly to Aberdee Drawing Title Figure 25.34 - Sensitivity Test 2045 Forecast AADTs Do Minimium	
Drawing Number Project Originator Volume A96PEA - AMAR - GEN	n
SWI - DR - TR - 000 Location Type Role Nur	I



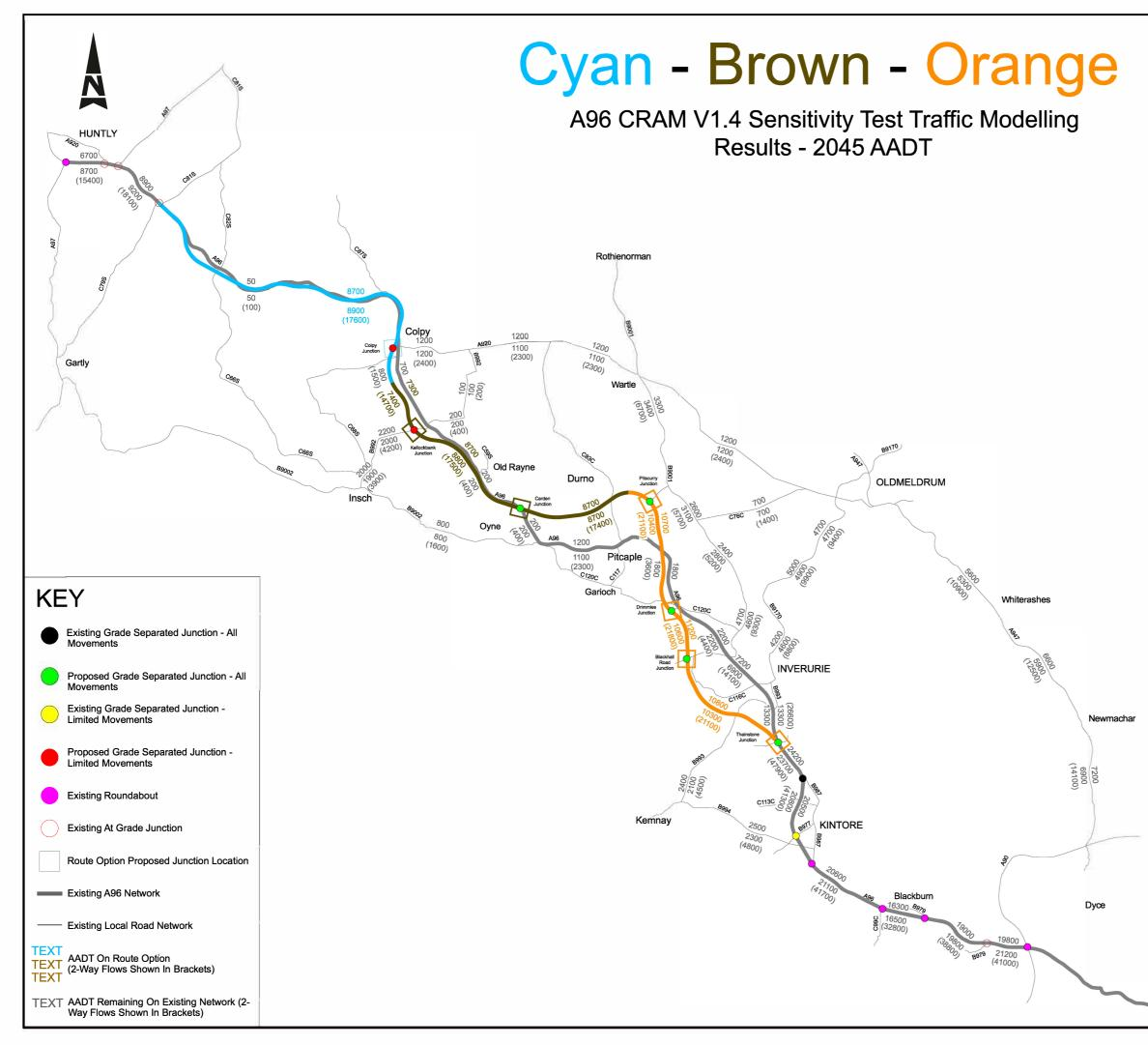
	factored	ows shown a from the Ea utputs (2045	arly AM, AN	I, PM and Ir	nterpeak one	
	2. The Exi existing	sting Junction A96 in Figu	ns within the ure 25.34 -	scheme ext Do-Minimu	ents shown m will conti	nue to
		in place uno n Figures 25 .		-	end-to-end o	options
	e.					
	-	ing a				
	C01	BSMI 17/12/20	FISL 17/12/20	LCUN 17/12/20	YSUL 17/12/20	GMAC 17/12/20
	Rev	Created	Checked	Reviewed	Approved	Authorised
	Scale @ A3: © Crown copyr	NTS		No: 250002-		: STAGE 2
	© Aberdeenshi	re Council (2020 c sector information	D).	•		
		64		\lesssim	/ me	V
	DU EAST C	JALLING MEHUNTLY TO ABERDEEN	TRANS	SPORT AND	hup	
-		ualling E	East of H	Huntly to	Aberde	een
		25.35 -				
		vity Test orecast	t AADTs			
			lialat O	ntion		
	Cyan - Drawing No	Pink - \			Volum	ne
	Cyan -	Pink - \	Origir - AM	ator AR - - DR	GEN - TR - 0	N =



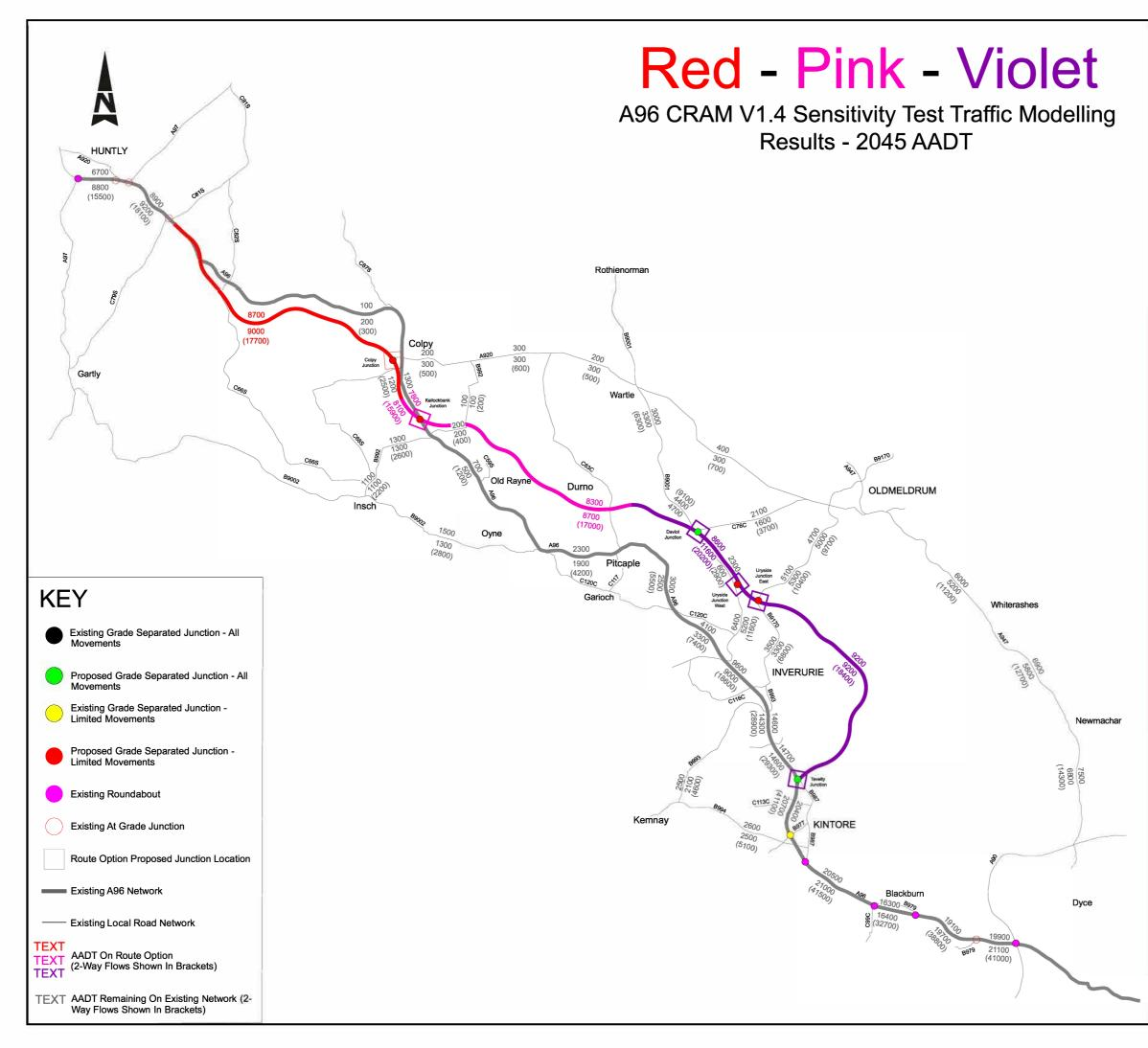
factored from	shown are 24-h n the Early AM ts (2045 CRAM	I, AM, PM and	Interpeak one	
existing A96	Junctions within in Figure 25.	34 - Do-Minim	ium will conti	nue to
	lace under eac J ures 25.35 to 2	-	i ena-io-ena c	options
17	SMI FIS //12/20 17/12	/20 17/12/20		GMAC 17/12/20 Authorised
17		/20 17/12/20	17/12/20	
17 Rev Cr Scale @ A3: NTS	7/12/20 17/12 reated Check	/20 17/12/20 ked Reviewed	17/12/20 Approved	17/12/20 Authorised
17 Rev Cr	7/12/20 17/12 reated Check Project ind database right (uncil (2020).	17/12/20 ked Reviewed t Ref. No: 25000 2020). All rights res	17/12/20 d Approved 02-92 Stage served. OS 10004	17/12/20 Authorised
17 Rev Cr Scale @ A3: NTS © Crown copyright a © Aberdeenshire Co	7/12/20 17/12 reated Check Project ind database right (uncil (2020).	17/12/20 ked Reviewed t Ref. No: 25000 2020). All rights res	17/12/20 d Approved 02-92 Stage served. OS 10004	17/12/20 Authorised
17 Rev Cr Scale @ A3: NTS © Crown copyright a © Aberdeenshire Co	V12/20 17/12 reated Check Project Ind database right (uncil (2020). or information licen	17/12/20 ked Reviewed t Ref. No: 25000 2020). All rights res	17/12/20 d Approved 02-92 Stage served. OS 10004	17/12/20 Authorised
IT Rev Cr Scale @ A3: NTS © Crown copyright a © Aberdeenshire Co Contains public sector Contains public sector Contains public sector Project Name A96 Dual	V12/20 17/12 reated Check Projec ind database right (uncil (2020). or information licen	(20 17/12/20 ked Reviewed t Ref. No: 25000 2020). All rights res sed under the Oper TRANSPORT TRANSPORT	17/12/20 d Approved D2-92 Stage served. OS 10004 n Government Lic	17/12/20 Authorised : STAGE 2 16668. sence v3.0.
IT Rev Cr Scale @ A3: NTS © Crown copyright a © Aberdeenshire Co Contains public sector Contains public sector Dual Extrement Project Name A96 Dual Drawing Title Figure 25	V12/20 17/12 reated Check S Project and database right (uncil (2020). or information licent VIC ABENDEN LING East (5.36 -	(20 17/12/20 ked Reviewed t Ref. No: 25000 2020). All rights res sed under the Oper TRANSPORT TRANSPORT	17/12/20 d Approved D2-92 Stage served. OS 10004 n Government Lic	17/12/20 Authorised : STAGE 2 16668. sence v3.0.
17 Rev Scale @ A3: NTS © Crown copyright a © Aberdeenshire Co Contains public sector Project Name A96 Dual Drawing Title Figure 25 Sensitivity 2045 Fore	17/12 17/12 reated Check reated Check	17/12/20 Ked Reviewed t Ref. No: 25000 2020). All rights res sed under the Oper TRANSPORT TRANSPORT Of Huntly OTS	17/12/20 1 Approved 22-92 Stage served. OS 10004 In Government Lic ADDE to Aberde	17/12/20 Authorised : STAGE 2 16668. sence v3.0.
17 Rev Cr Scale @ A3: NTS © Crown copyright a © Aberdeenshire Co Contains public sector Contains public sector Project Name A96 Dual Drawing Title Figure 25 Sensitivity 2045 Fore Cyan - Pin Drawing Number Drawing	17/12 17/12 reated Check reated Check	17/12/20 Ked Reviewed t Ref. No: 25000 2020). All rights res sed under the Oper TRANSPORT TRANSPORT Of Huntly OTS	17/12/20 1 Approved 22-92 Stage served. OS 10004 In Government Lic ADDE to Aberde	17/12/20 Authorised
IT Rev Cr Scale @ A3: NTS © Crown copyright a © Aberdeenshire Co Contains public sector Contains public sector Project Name A96 Dual Drawing Title Figure 25 Sensitivity 2045 Fore Cyan - Pii Drawing Numbe I Project	17/12 17/12 reated Check reated Check	17/12/20 Reviewed Reviewed Reviewed Reviewed 2020). All rights res sed under the Open Reviewed 2020). All rights res sed under the Open Reviewed 2020). All rights res Second All rights res Seco	17/12/20 1 Approved 12-92 IStage served. OS 10004 In Government Lic APPS to Aberde to Aberde Volum - GEN R - TR - C	17/12/20 Authorised



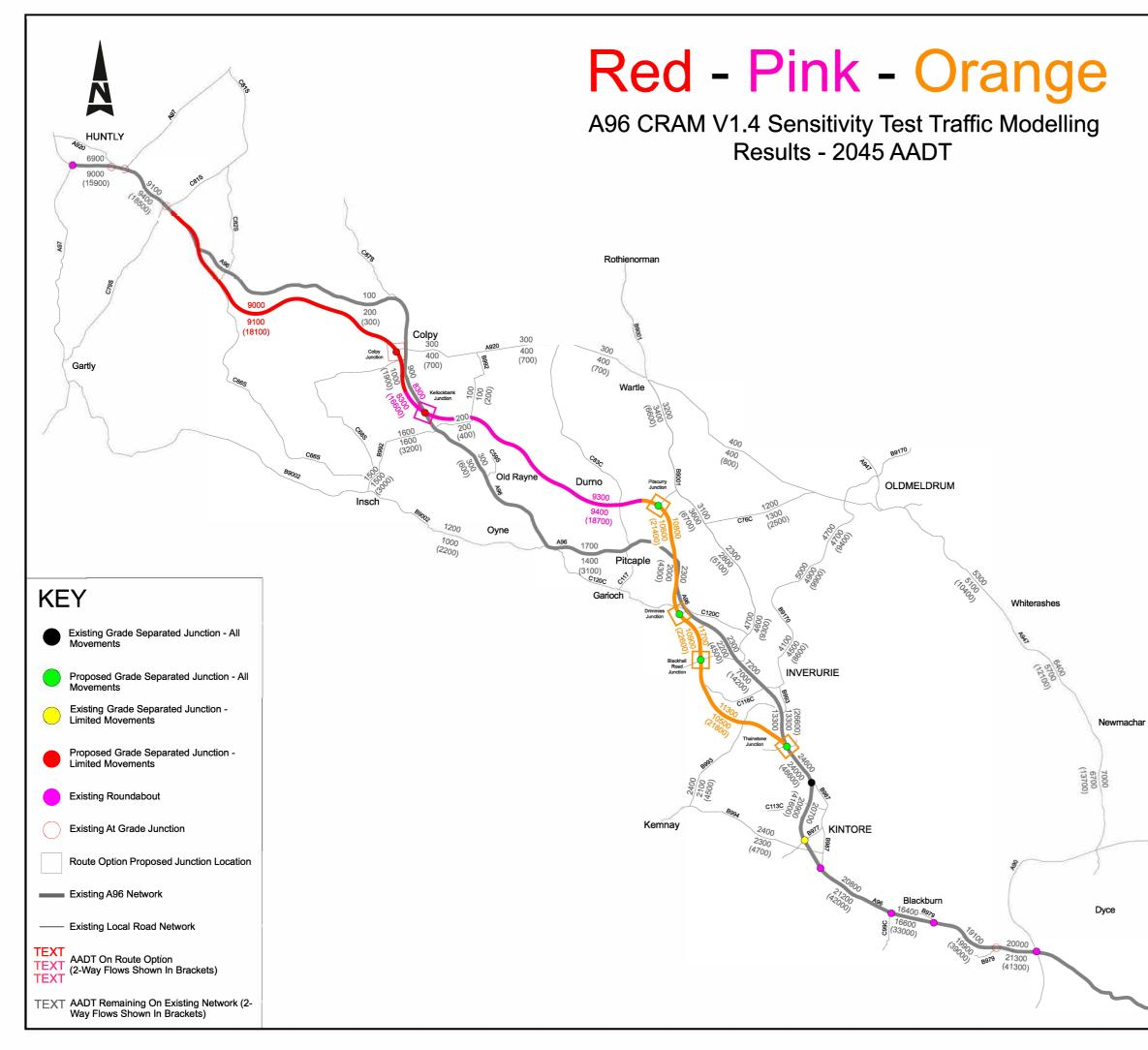
	NOTES 1. Traffic flows shown are 24-hour AADTs (vehicles per day (vpd)) factored from the Early AM, AM, PM and Interpeak one hour model outputs (2045 CRAM Economic model V1.4).
	 model outputs (2045 CRAM Economic model V1.4). The Existing Junctions within the scheme extents shown on the existing A96 in Figure 25.34 - Do-Minimum will continue to
	remain in place under each of the eight end-to-end options shown in Figures 25.35 to 25.42.
1	
	C01 BSMI FISL LCUN YSUL GMAC 17/12/20 17/12/20 17/12/20 17/12/20 17/12/20
	Rev Created Checked Reviewed Approved Authorised
	Scale @ A3: NTS Project Ref. No: 250002-92 Stage: STAGE 2
	© Crown copyright and database right (2020). All rights reserved. OS 100046668. © Aberdeenshire Council (2020). Contains public sector information licensed under the Open Government Licence v3.0.
	SCOTLAND Project Name
	A96 Dualling East of Huntly to Aberdeen
	A96 Dualling East of Huntly to Aberdeen Drawing Title Figure 25.37 -
	Drawing Title Figure 25.37 - Sensitivity Test
	Drawing Title Figure 25.37 - Sensitivity Test 2045 Forecast AADTs Cyan - Brown - Violet Option
	Drawing Title Figure 25.37 - Sensitivity Test 2045 Forecast AADTs
	Drawing Title Figure 25.37 - Sensitivity Test 2045 Forecast AADTs Cyan - Brown - Violet Option Drawing Number Project Originator Volume



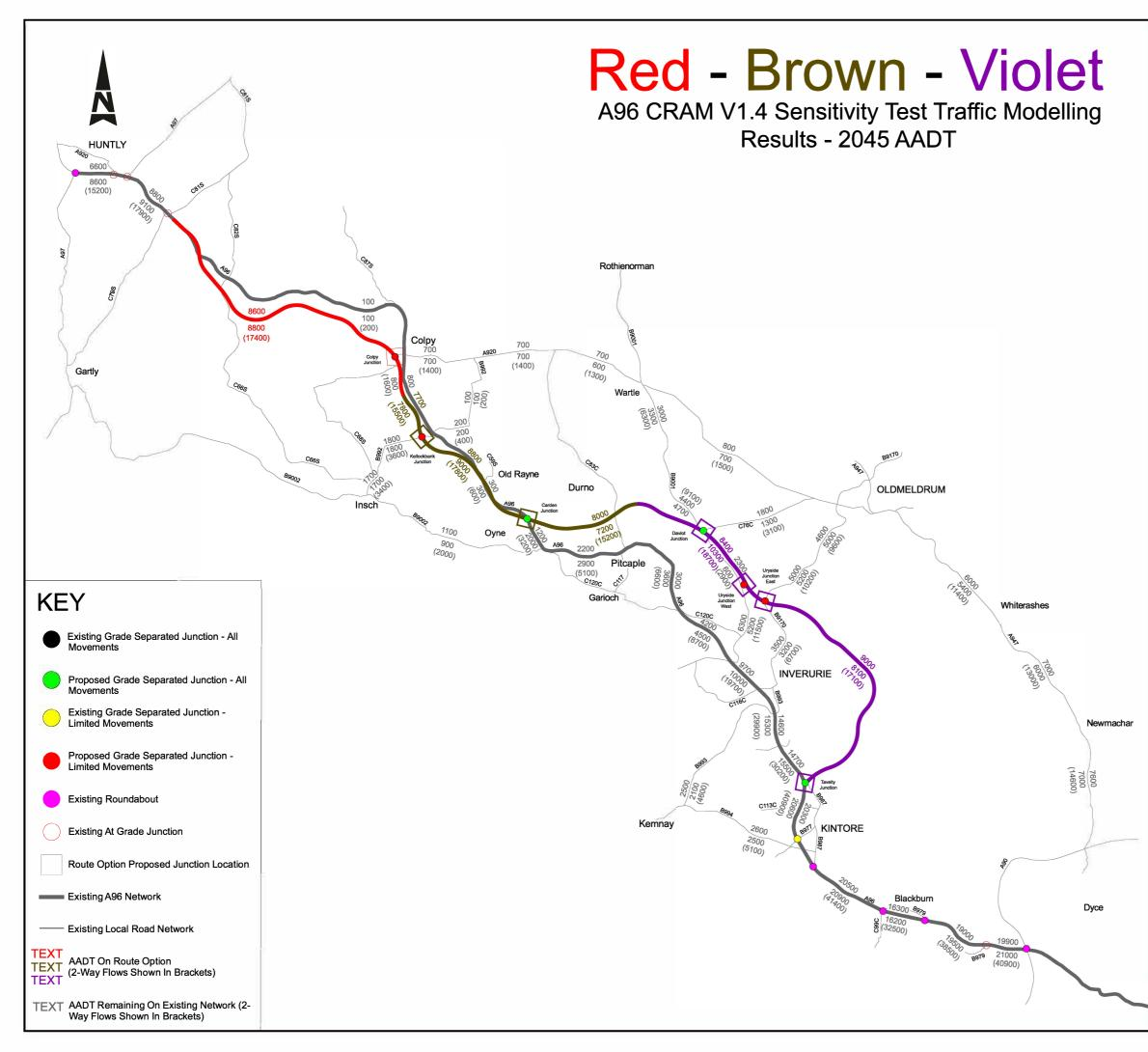
factored	from the Ea	arly AM, AN		nterpeak on	
2. The Exi	outputs (2045 isting Junction A96 in Fig u	ns within the	scheme ext	ents shown	
	in place und n Figures 25 .		-	end-to-end o	options
C01	BSMI	FISL	LCUN	YSUL	GMAC
C01 Rev	BSMI 17/12/20 Created	FISL 17/12/20 Checked	LCUN 17/12/20 Reviewed	YSUL 17/12/20 Approved	GMAC 17/12/20 Authorised
Rev	17/12/20 Created	17/12/20 Checked	17/12/20 Reviewed	17/12/20 Approved	17/12/20 Authorised
Rev Scale @ A3 © Crown copy Ø Aberdeensh	17/12/20 Created	17/12/20 Checked Project Ref. se right (2020) 0).	17/12/20 Reviewed No: 250002	17/12/20 Approved 92 Stage ved. OS 10004	17/12/20 Authorised : STAGE 2 16668.
Rev Scale @ A3 © Crown copy Ø Aberdeensh	17/12/20 Created	17/12/20 Checked Project Ref. se right (2020) 0).	17/12/20 Reviewed No: 250002	17/12/20 Approved 92 Stage ved. OS 10004	17/12/20 Authorised : STAGE 2 16668.
Rev Scale @ A3 © Crown copy Ø Aberdeensh	17/12/20 Created	17/12/20 Checked Project Ref. se right (2020) 0).	17/12/20 Reviewed No: 250002	17/12/20 Approved 92 Stage ved. OS 10004	17/12/20 Authorised : STAGE 2 16668.
Rev Scale @ A3 © Crown copy © Aberdeensh Contains publi	17/12/20 Created	17/12/20 Checked Project Ref. se right (2020) 0).	17/12/20 Reviewed No: 250002- All rights reser	17/12/20 Approved 92 Stage ved. OS 10004	17/12/20 Authorised : STAGE 2 16668.
Rev Scale @ A3 © Crown copy © Aberdeensh Contains publi	17/12/20 Created : NTS right and databa ire Council (202/ c sector informa	17/12/20 Checked Project Ref. se right (2020) 0). tion licensed un TRANS	17/12/20 Reviewed No: 2500024 All rights reser ader the Open O	17/12/20 Approved 92 Stage ved. OS 10004 Government Lic	17/12/20 Authorised : STAGE 2 16668. :ence v3.0.
Rev Scale @ A3 © Crown copy © Aberdeensh Contains public Dest Project Na A96 D Drawing Ti	IT/12/20 Created : NTS right and databa ire Council (2022 c sector informa SALLING OF HUNTLY TO ABEADEEN me ualling E tle	17/12/20 Checked Project Ref. se right (2020) 0). tion licensed un TRANS	17/12/20 Reviewed No: 2500024 All rights reser ader the Open O	17/12/20 Approved 92 Stage ved. OS 10004 Government Lic	17/12/20 Authorised : STAGE 2 16668. :ence v3.0.
Rev Scale @ A3 © Crown copy © Aberdeensh Contains publi Description Project Na A96 D Drawing Ti Figure Sensit	IT/12/20 Created Created : NTS right and databa ire Council (202) c sector informa sector informa information sector informa information sector information sector in	17/12/20 Checked Project Ref. se right (2020) 0). tion licensed un TRANS East of H	17/12/20 Reviewed	17/12/20 Approved 92 Stage ved. OS 10004 Government Lic	17/12/20 Authorised : STAGE 2 16668. :ence v3.0.
Rev Scale @ A3 © Crown copy @ Aberdeensh Contains public Project Na A96 D Drawing Ti Figure Sensit 2045 F Cyan -	IT/12/20 Created Created :NTS right and databa ire Council (2022 c sector informa sector informa c sector informa sector informa information c sector informa sector informa sector informa sector informa sector informa sector informa sector information sector i	17/12/20 Checked Project Ref. se right (2020) 0). tion licensed un TRANS TRANS TRANS TRANS	17/12/20 Reviewed	17/12/20 Approved 92 Stage ved. OS 10004 Government Lic Covernment Lic	17/12/20 Authorised : STAGE 2 16668. :ence v3.0.
Rev Scale @A3 © Crown copy © Aberdeensh Contains publi Project Na A96 D Drawing Ti Figure Sensit 2045 F Cyan - Drawing N	17/12/20 Created Created :NTS right and databa ire Council (2021 c sector informa sector informa c sector informa c sector informa me ualling E the 25.38 - ivity Tes orecast - Brown umber roject	17/12/20 Checked Project Ref. se right (2020) 0). tion licensed ur TRANS TEAST OF H TADTS - Orang	17/12/20 Reviewed	17/12/20 Approved 92 Stage ved. OS 10004 Sovernment Lic Covernment Lic Covernment Lic Covernment Lic	17/12/20 Authorised : STAGE 2 166688. sence v3.0.
Rev Scale @A3 © Crown copy © Aberdeensh Contains publi Project Na A96 D Drawing Ti Figure Sensit 2045 F Cyan - Drawing N	IT/12/20 Created Created :NTS right and databa ire Council (2021 c sector informa sector informa	17/12/20 Checked Project Ref. se right (2020) 0). tion licensed ur TRANS TEAST OF H East of H t AADTs - Orang	17/12/20 Reviewed All rights reserved All righ	17/12/20 Approved 92 Stage ved. OS 10004 Government Lic ADDE Aberdo	17/12/20 Authorised : STAGE 2 166688. sence v3.0.



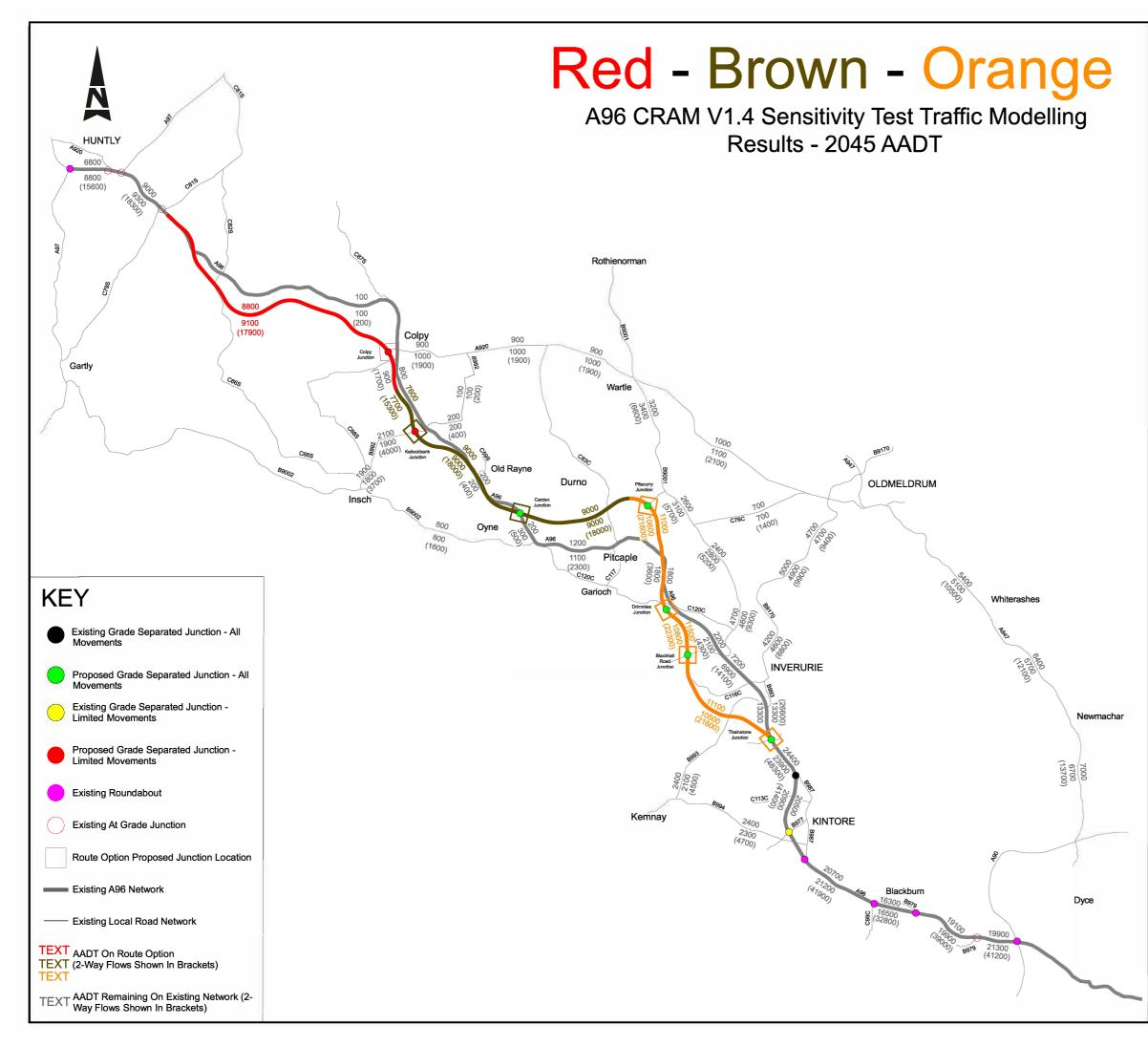
factored model o 2. The Existing remain	ows shown a from the E utputs (2045 sting Junction A96 in Figu in place un n Figures 25	arly AM, AM CRAM Ecor ns within the ure 25.34 - der each o	<i>I</i> , PM and I nomic model scheme ext Do-Minimu f the eight	nterpeak on V1.4). tents shown m will conti	e hour on the nue to
C01	BSMI	FISL	LCUN	YSUL	GMAC
Rev	17/12/20 Created	17/12/20 Checked	17/12/20 Reviewed	17/12/20 Approved	17/12/20 Authorised
Scale @ A3:	NTS	Project Ref	. No: 250002	-92 Stars	: STAGE 2
© Crown copyr © Aberdeenshi	ight and databa re Council (202 sector informa	ise right (2020) 0).). All rights rese	rved. OS 10004	16668.
DU EAST O	I SISSI ALLING	TRAN	SPORT		Y
	ualling E	East of I	Huntly to	Aberd	een
Sensiti 2045 F Red - I	25.39 - vity Tes orecast Pink - Vi				
Drawing Nu	umber	8	23		
	oject SPEA	l Origin - AM		Volum GE	
		- AM	AR - - DR	GEN - TR - 0	N =



factored	ows shown a from the Ea utputs (2045	arly AM, AN	I, PM and li	nterpeak on	
2. The Exis existing	sting Junction A96 in Fig	ns within the u re 25.34 -	scheme ext Do-Minimu	ents shown m will conti	nue to
	in place und n Figures 25 .			end-to-end o	options
C01	BSMI	FISL	LCUN	YSUL 17/12/20	GMAC
C01 Rev	BSMI 17/12/20 Created	FISL 17/12/20 Checked	LCUN 17/12/20 Reviewed	YSUL 17/12/20 Approved	GMAC 17/12/20 Authorised
Rev Scale @ A3:	17/12/20 Created NTS	17/12/20 Checked Project Ref.	17/12/20 Reviewed No: 250002-	17/12/20 Approved -92 Stage	17/12/20 Authorised
Rev Scale @ A3: © Crown copyr © Aberdeenshi	17/12/20 Created	17/12/20 Checked Project Ref. se right (2020) 0).	17/12/20 Reviewed No: 250002- All rights reser	17/12/20 Approved 92 Stage ved. OS 10004	17/12/20 Authorised : STAGE 2 46668.
Rev Scale @ A3: © Crown copyr © Aberdeenshi	17/12/20 Created NTS ight and databa re Council (2021	17/12/20 Checked Project Ref. se right (2020) 0).	17/12/20 Reviewed No: 250002- All rights reser	17/12/20 Approved 92 Stage ved. OS 10004	17/12/20 Authorised : STAGE 2 46668.
Rev Scale @ A3: © Crown copyr © Aberdeenshi Contains public	17/12/20 Created NTS ight and databa re Council (2021	17/12/20 Checked Project Ref. se right (2020) 0).	17/12/20 Reviewed No: 250002- All rights reser	17/12/20 Approved 92 Stage ved. OS 10004	17/12/20 Authorised : STAGE 2 46668.
Rev Scale @ A3: © Crown copyr © Aberdeenshi Contains public	17/12/20 Created NTS ight and databa re Council (2020 : sector information sector informa	17/12/20 Checked Project Ref. se right (2020) 0). tion licensed ur	17/12/20 Reviewed No: 250002- All rights reser ader the Open C	17/12/20 Approved 92 Stage ved. OS 10004 Government Lic	17/12/20 Authorised : STAGE 2 46668. :ence v3.0.
Rev Scale @ A3: © Crown copyr © Aberdeenshi Contains public Contains public Project Nar A96 Du Drawing Tit Figure	17/12/20 Created NTS ight and databa re Council (2021 sector information sector informati	17/12/20 Checked Project Ref. se right (2020) 0). tion licensed ur TRANK SCOTT	17/12/20 Reviewed No: 250002- All rights reser ader the Open C	17/12/20 Approved 92 Stage ved. OS 10004 Government Lic	17/12/20 Authorised : STAGE 2 46668. :ence v3.0.
Rev Scale @ A3: © Crown copyr © Aberdeenshi Contains public Contains public Project Nar A96 Du Drawing Tit Figure Sensiti 2045 F	17/12/20 Created NTS ight and databa re Council (202) sector information sector informati	17/12/20 Checked Project Ref. se right (2020) 0). tion licensed ur TRANS East of H	17/12/20 Reviewed	17/12/20 Approved 92 Stage ved. OS 10004 Government Lic	17/12/20 Authorised : STAGE 2 46668. :ence v3.0.
Rev Scale @ A3: © Crown copyr © Aberdeenshi Contains public Drawing public Project Nar A96 Du Drawing Tit Figure Sensiti 2045 F Red - F Drawing Nu	17/12/20 Created NTS ight and databa re Council (2021 sector information sector informati	17/12/20 Checked Project Ref. se right (2020) 0). tion licensed ur TRANS East of H t AADTs range C	17/12/20 Reviewed	17/12/20 Approved 92 Stage ved. OS 10004 Government Lic	17/12/20 Authorised : STAGE 2 46668. xence v3.0.
Rev Scale @ A3: © Crown copyr © Aberdeenshi Contains public Draving public Project Nar A96 Du Drawing Tit Figure Sensiti 2045 F Red - F Red - F	17/12/20 Created NTS ight and databa re Council (202 is sector informa esctor informa is sector informa information informatio	17/12/20 Checked Project Ref. se right (2020) 0). tion licensed ur TRANS East of H t AADTs range C	17/12/20 Reviewed	17/12/20 Approved 92 Stage ved. OS 10004 Government Lic	17/12/20 Authorised : STAGE 2 46668. xence v3.0.



	NOTES 1. Traffic flows shown are 24-hour AADTs (vehicles per day (vpd)) factored from the Early AM, AM, PM and Interpeak one hour model outputs (2045 CRAM Economic model V1.4).
	 The Existing Junctions within the scheme extents shown on the existing A96 in Figure 25.34 - Do-Minimum will continue to
	remain in place under each of the eight end-to-end options shown in Figures 25.35 to 25.42 .
2	
	C01 BSMI FISL LCUN YSUL GMAC 17/12/20 17/12/20 17/12/20 17/12/20 17/12/20
	17/12/20 17/12/20 17/12/20 17/12/20 17/12/20 Rev Created Checked Reviewed Approved Authorised Scale @ A3: NTS Project Ref. No: 250002-92 Stage: STAGE 2
	17/12/20 17/12/20 17/12/20 17/12/20 17/12/20 Rev Created Checked Reviewed Approved Authorised
	17/12/20 17/12/20 17/12/20 17/12/20 Rev Created Checked Reviewed Approved Authorised Scale @ A3: NTS Project Ref. No: 250002-92 Stage: STAGE 2 © Crown copyright and database right (2020). All rights reserved. OS 100046668. © Aberdeenshire Council (2020).
	17/12/20 17/12/20 17/12/20 17/12/20 Rev Created Checked Reviewed Approved Authorised Scale @ A3: NTS Project Ref. No: 250002-92 Stage: STAGE 2 © Crown copyright and database right (2020). All rights reserved. OS 100046668. © Aberdeenshire Council (2020).
	17/12/20 17/12/20 17/12/20 17/12/20 Rev Created Checked Reviewed Approved Authorised Scale @ A3: NTS Project Ref. No: 250002-92 Stage: STAGE 2 @ Crown copyright and database right (2020). All rights reserved. OS 100046668. Aberdeenshire Council (2020). Contains public sector information licensed under the Open Government Licence v3.0. Image: Stage:
	17/12/20 17/12/20 17/12/20 17/12/20 Rev Created Checked Reviewed Approved Authorised Scale @ A3: NTS Project Ref. No: 250002-92 Stage: STAGE 2 © Crown copyright and database right (2020). All rights reserved. OS 100046668. © Aberdeenshire Council (2020). Contains public sector information licensed under the Open Government Licence v3.0. Project Name A966 Dualling East of Huntly to Aberdeen Drawing Title Figure 25.41 -
	17/12/20 17/12/20 17/12/20 17/12/20 Rev Created Checked Reviewed Approved Authorised Scale @ A3: NTS Project Ref. No: 250002-92 Stage: STAGE 2 © Crown copyright and database right (2020). All rights reserved. OS 100046668. © Aberdeenshire Council (2020). Contains public sector information licensed under the Open Government Licence v3.0. Project Name A966 Dualling East of Huntly to Aberdeen Drawing Title Figure 25.41 - Sensitivity Test 2045 Forecast AADTs
	17/12/20 17/12/20 17/12/20 17/12/20 17/12/20 Rev Created Checked Reviewed Approved Authorised Scale @ A3: NTS Project Ref. No: 250002-92 Stage: STAGE 2 @ Crown copyright and database right (2020). All rights reserved. OS 100046668. Aberdeenshire Council (2020). Contains public sector information licensed under the Open Government Licence v3.0. Ontains public sector information licensed under the Open Government Licence v3.0. Project Name A96 Dualling East of Huntly to Aberdeen Drawing Title Figure 25.41 - Sensitivity Test 2045 Forecast AADTs Red - Brown - Violet Option
	17/12/20 17/12/20 17/12/20 17/12/20 17/12/20 Rev Created Checked Reviewed Approved Authorised Scale @ A3: NTS Project Ref. No: 250002-92 Stage: STAGE 2 @ Crown copyright and database right (2020). All rights reserved. OS 100046668. Aberdeenshire Council (2020). Contains public sector information licensed under the Open Government Licence v3.0. Ontains public sector information licensed under the Open Government Licence v3.0. Project Name A96 Dualling East of Huntly to Aberdeen Drawing Title Figure 25.41 - Sensitivity Test 2045 Forecast AADTs Red - Brown - Violet Option Drawing Number Project I Project I Originator Volume
	17/12/20 17/12/20 17/12/20 17/12/20 17/12/20 Rev Created Checked Reviewed Approved Authorised Scale @ A3: NTS Project Ref. No: 250002-92 Stage: STAGE 2 @ Crown copyright and database right (2020). All rights reserved. OS 100046668. @ Aberdeenshire Council (2020). Contains public sector information licensed under the Open Government Licence v3.0. Image: Stage: Sta



factored model ou 2. The Exis existing remain i	ows shown a from the Ea utputs (2045 (sting Junction A96 in Figu in place und Figures 25 .	arly AM, AN CRAM Econ is within the ire 25.34 - ler each of	l, PM and omic model scheme ex Do-Minimu the eight	V1.4). ttents shown ım will conti	e hour on the nue to
C01	BSMI 17/12/20	FISL 17/12/20	LCUN 17/12/20	YSUL 17/12/20	GMAC 17/12/20
Rev	Created	Checked	Reviewed	Approved	Authorised
Scale @ A3:	NTS	Project Ref.	No: 250002	-92 Stare	: STAGE 2
© Crown copyri	ight and databas	se right (2020).			
	re Council (2020 sector informati		nder the Open	Government Lie	cence v3.0.
	ALLING FHUNTLY TO ABERDEEN	TRANS	PORT	4 me	Y
Project Nan A96 Du	ne Jalling E	ast of H	luntly to	o Aberd	een
Drawing Tit Figure Sensiti 2045 F		t AADTs			
	umber oject SPEA -	Origir AM		Volun	
* Č	SWI Location		- DR	- TR - (000220 Number

Suitability Description Approved for Stage Complete

Revision C01

Suitability

Α

NOTES